

Nuneaton and Bedworth Borough Council Borough Plan –

Heritage Assessment – Appendix 3: Figures

Nuneaton and Bedworth Borough Council

Report prepared
by:
Ecus Ltd.
Brook Holt
3 Blackburn Road
Sheffield
S61 2DW
0114 266 9292

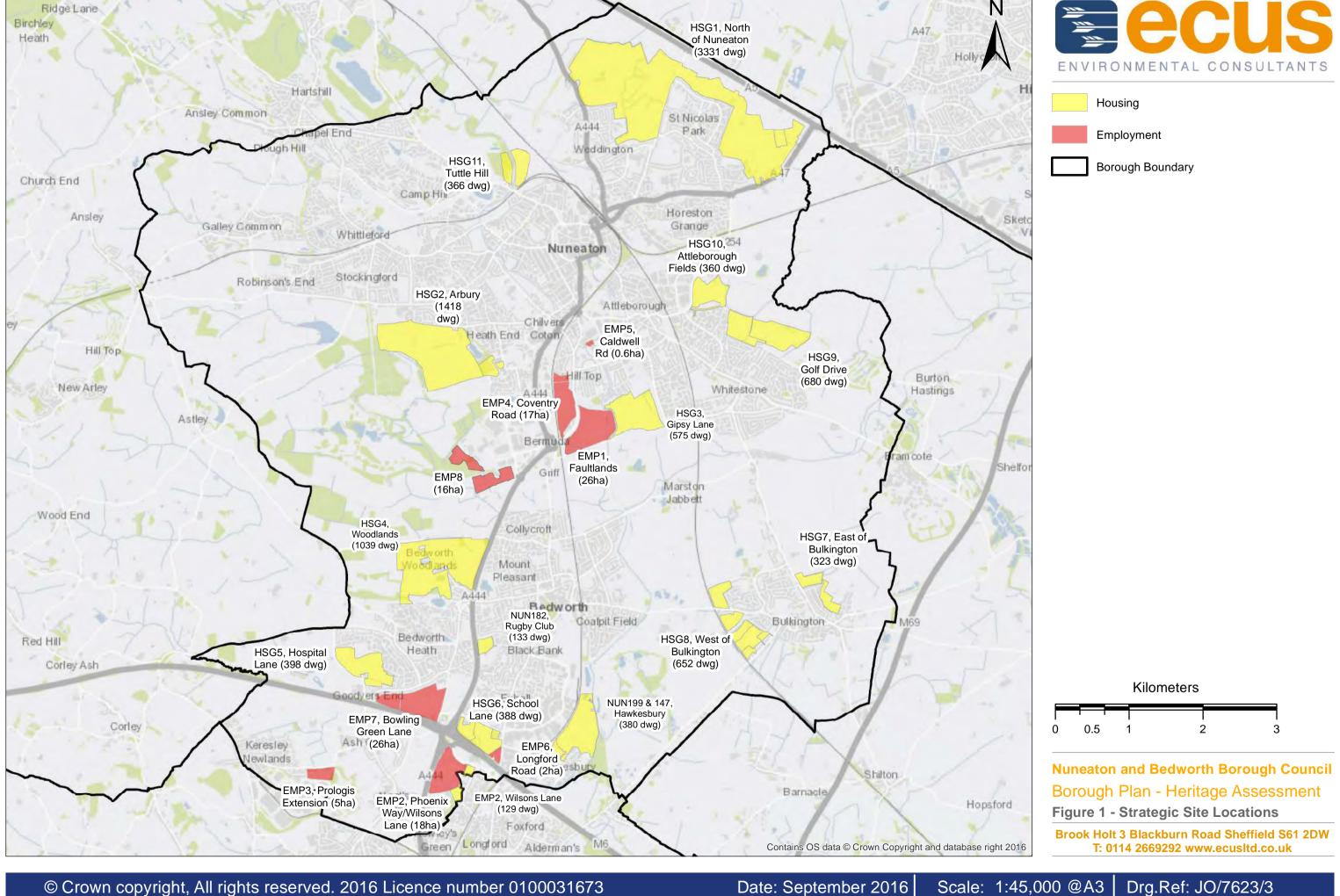


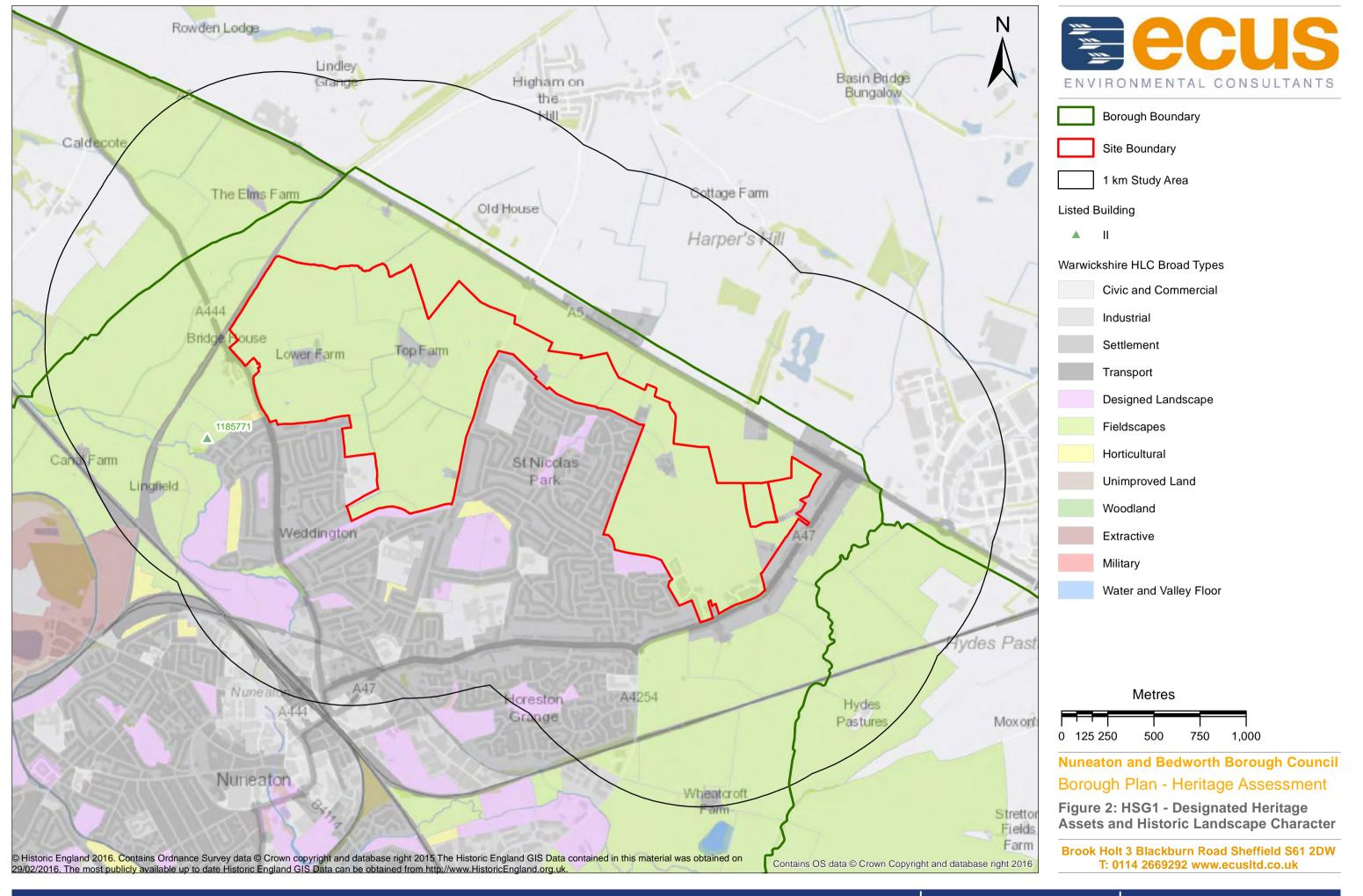
Contents

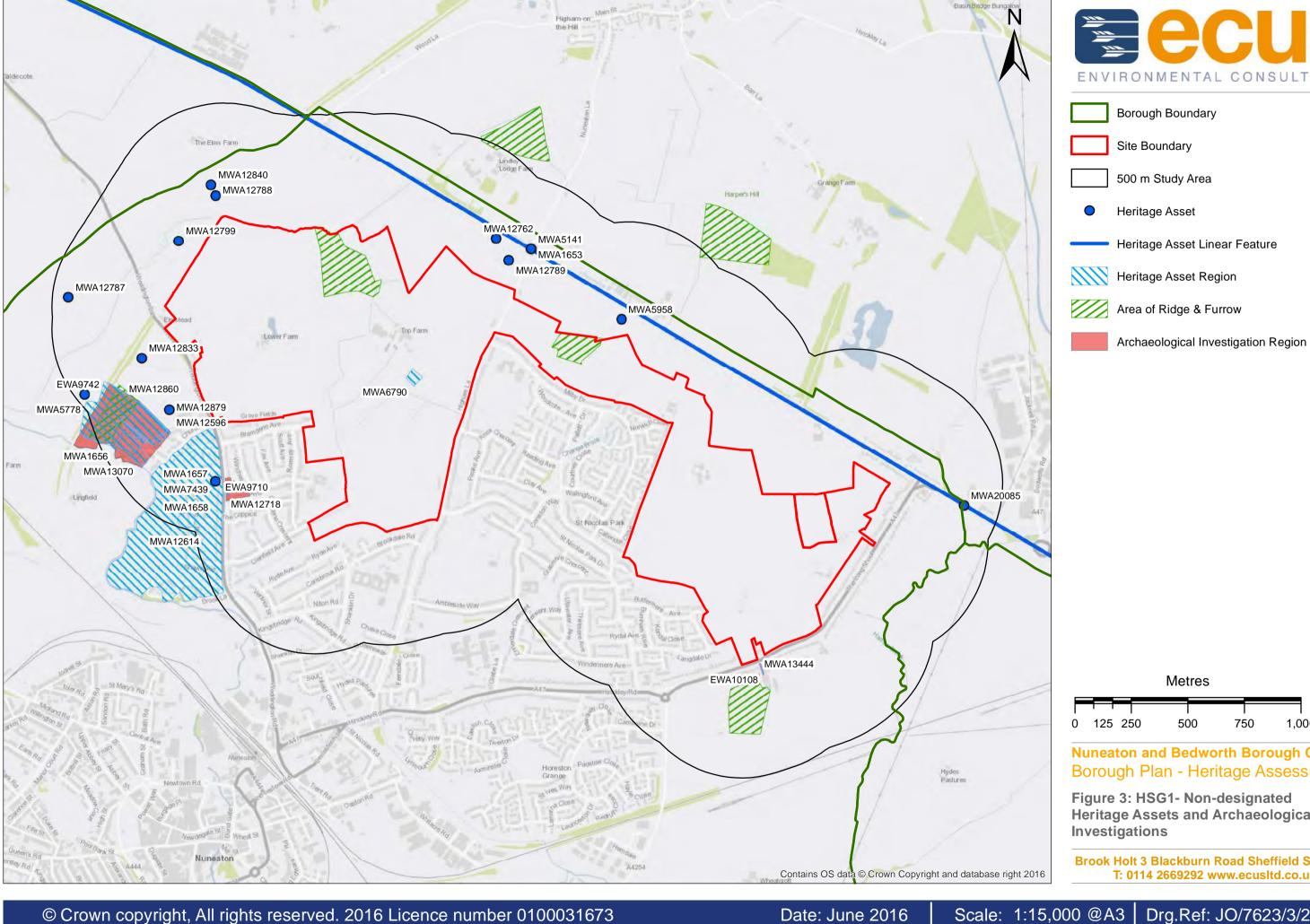
Figure Number	Figure Title
Figure 1	Strategic Site Locations
Figure 2	HSG1 – Designated Heritage Assets and Historic Landscape Character
Figure 3	HSG1 – Non-designated Heritage Assets and Archaeological Investigations
Figure 4	HSG2 – Designated Heritage Assets and Historic Landscape Character
Figure 5	HSG2 – Non-designated Heritage Assets and Archaeological Investigations
Figure 6	HSG3 – Designated Heritage Assets and Historic Landscape Character
Figure 7	HSG3 – Non-designated Heritage Assets and Archaeological Investigations
Figure 8	HSG4 – Designated Heritage Assets and Historic Landscape Character
Figure 9	HSG4 – Non-designated Heritage Assets and Archaeological Investigations
Figure 10	HSG5 – Designated Heritage Assets and Historic Landscape Character
Figure 11	HSG5 – Non-designated Heritage Assets and Archaeological Investigations
Figure 12	HSG6 – Designated Heritage Assets and Historic Landscape Character
Figure 13	HSG6 – Non-designated Heritage Assets and Archaeological Investigations
Figure 14	HSG7 – Designated Heritage Assets and Historic Landscape Character
Figure 15	HSG7 – Non-designated Heritage Assets and Archaeological Investigations
Figure 16	HSG8 – Designated Heritage Assets and Historic Landscape Character
Figure 17	HSG8 – Non-designated Heritage Assets and Archaeological Investigations
Figure 18	HSG9 – Designated Heritage Assets and Historic Landscape Character
Figure 19	HSG9 – Non-designated Heritage Assets and Archaeological Investigations
Figure 20	HSG10 – Designated Heritage Assets and Historic Landscape Character
Figure 21	HSG10 – Non-designated Heritage Assets and Archaeological Investigations
Figure 22	HSG11 – Designated Heritage Assets and Historic Landscape Character
Figure 23	HSG11 – Non-designated Heritage Assets and Archaeological Investigations
Figure 24	EMP1 – Designated Heritage Assets and Historic Landscape Character
Figure 25	EMP1 – Non-designated Heritage Assets and Archaeological Investigations
Figure 26	EMP2 – Designated Heritage Assets and Historic Landscape Character
Figure 27	EMP2 – Non-designated Heritage Assets and Archaeological Investigations
Figure 28	EMP2 – Designated Heritage Assets and Historic Landscape Character
Figure 29	EMP2 – Non-designated Heritage Assets and Archaeological Investigations
Figure 30	EMP3 – Designated Heritage Assets and Historic Landscape Character
Figure 31	EMP3 – Non-designated Heritage Assets and Archaeological Investigations
Figure 32	EMP4 – Designated Heritage Assets and Historic Landscape Character
Figure 33	EMP4 – Non-designated Heritage Assets and Archaeological Investigations
Figure 34	EMP5 – Designated Heritage Assets and Historic Landscape Character
Figure 35	EMP5 – Non-designated Heritage Assets and Archaeological Investigations
Figure36	EMP6 – Designated Heritage Assets and Historic Landscape Character
Figure 37	EMP6 – Non-designated Heritage Assets and Archaeological Investigations
Figure 38	EMP7 – Designated Heritage Assets and Historic Landscape Character
Figure 39	EMP7 – Non-designated Heritage Assets and Archaeological Investigations


Figure Number	Figure Title
Figure 40	EMP8 – Designated Heritage Assets and Historic Landscape Character
Figure 41	EMP8 – Non-designated Heritage Assets and Archaeological Investigations
Figure 42	NUN199 & NUN147 – Designated Heritage Assets and Historic Landscape Character
Figure 43	NUN199 & NUN147 – Non-designated Heritage Assets and Archaeological Investigations
Figure 44	NUN182 – Designated Heritage Assets and Historic Landscape Character
Figure 45	NUN182 – Non-designated Heritage Assets and Archaeological Investigations

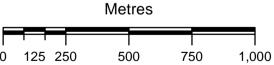






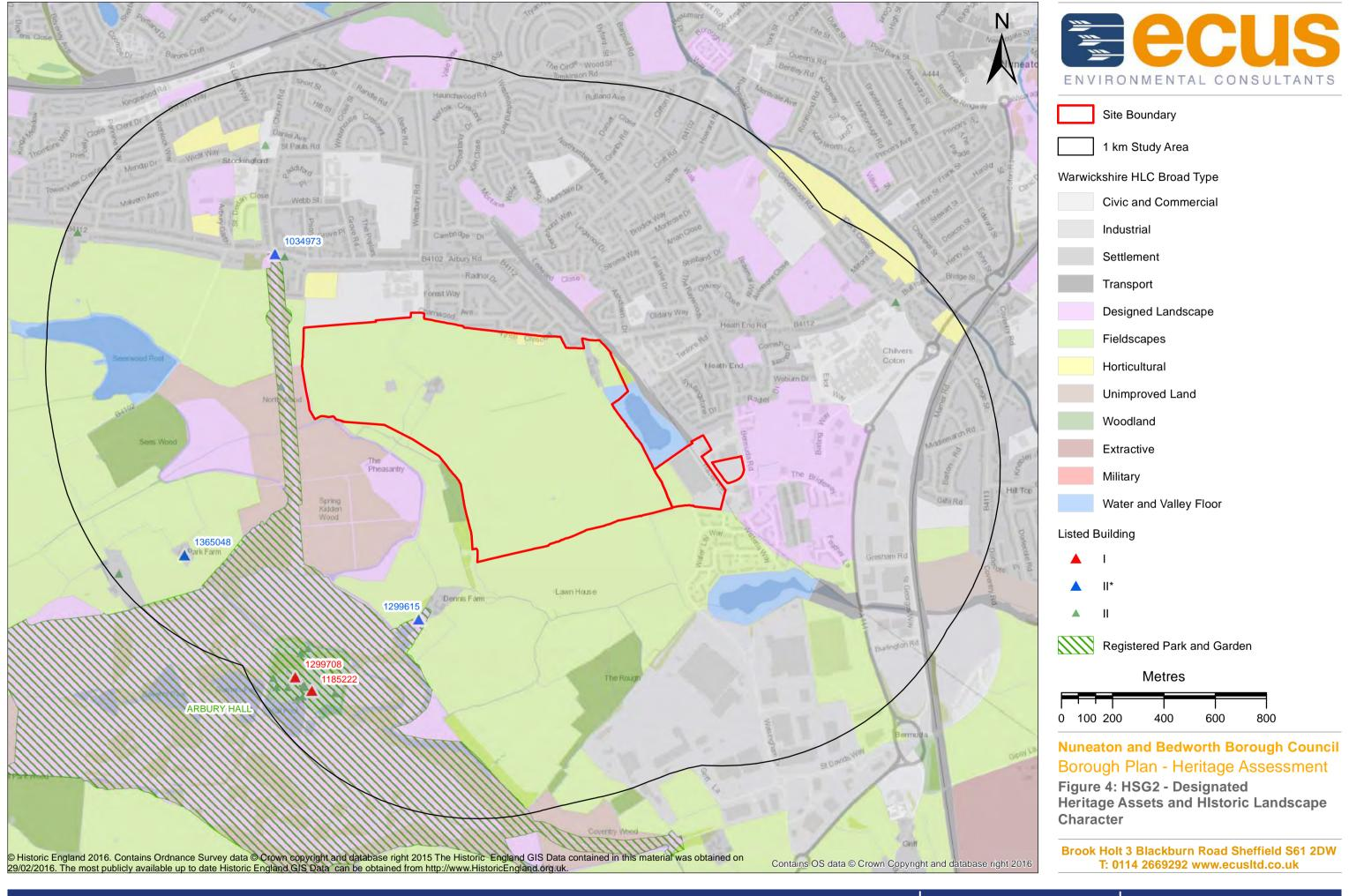


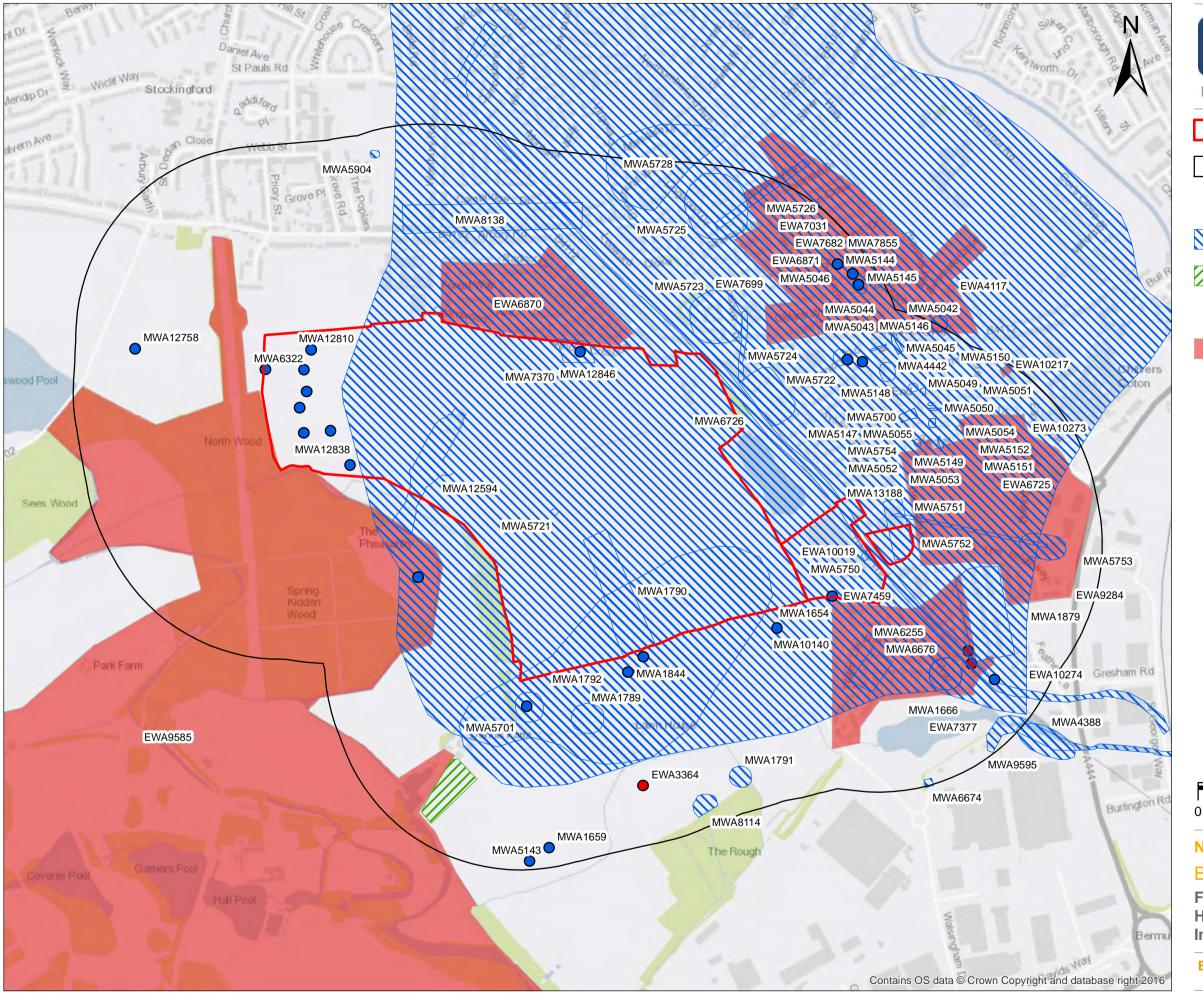




Nuneaton and Bedworth Borough Council Borough Plan - Heritage Assessment

Figure 3: HSG1- Non-designated **Heritage Assets and Archaeological Investigations**







500 m Study Area

Heritage Asset Point

Heritage Asset Region

Area of Ridge and Furrow

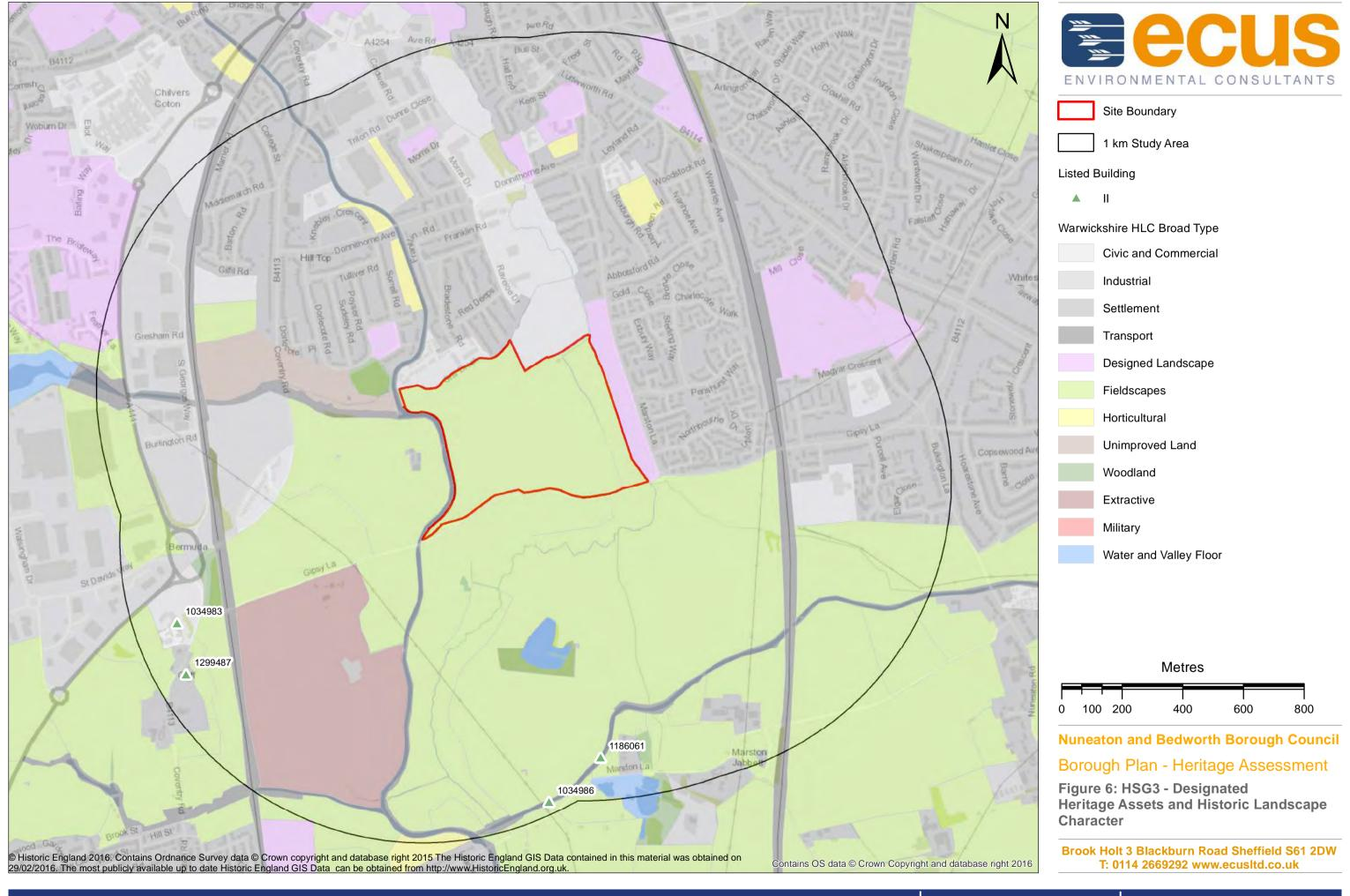
Archaeological Investigation

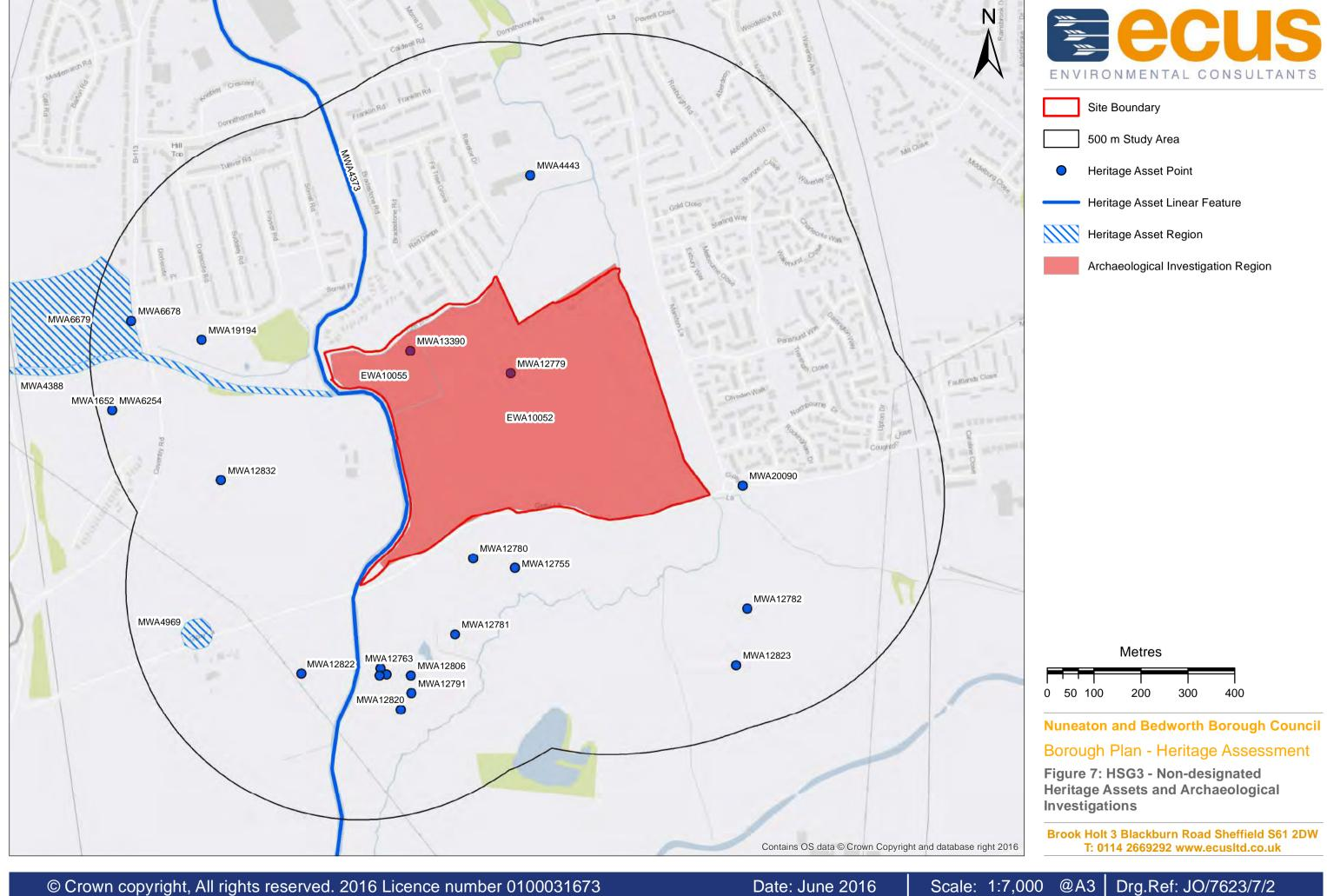
Archaeological Investigation Area

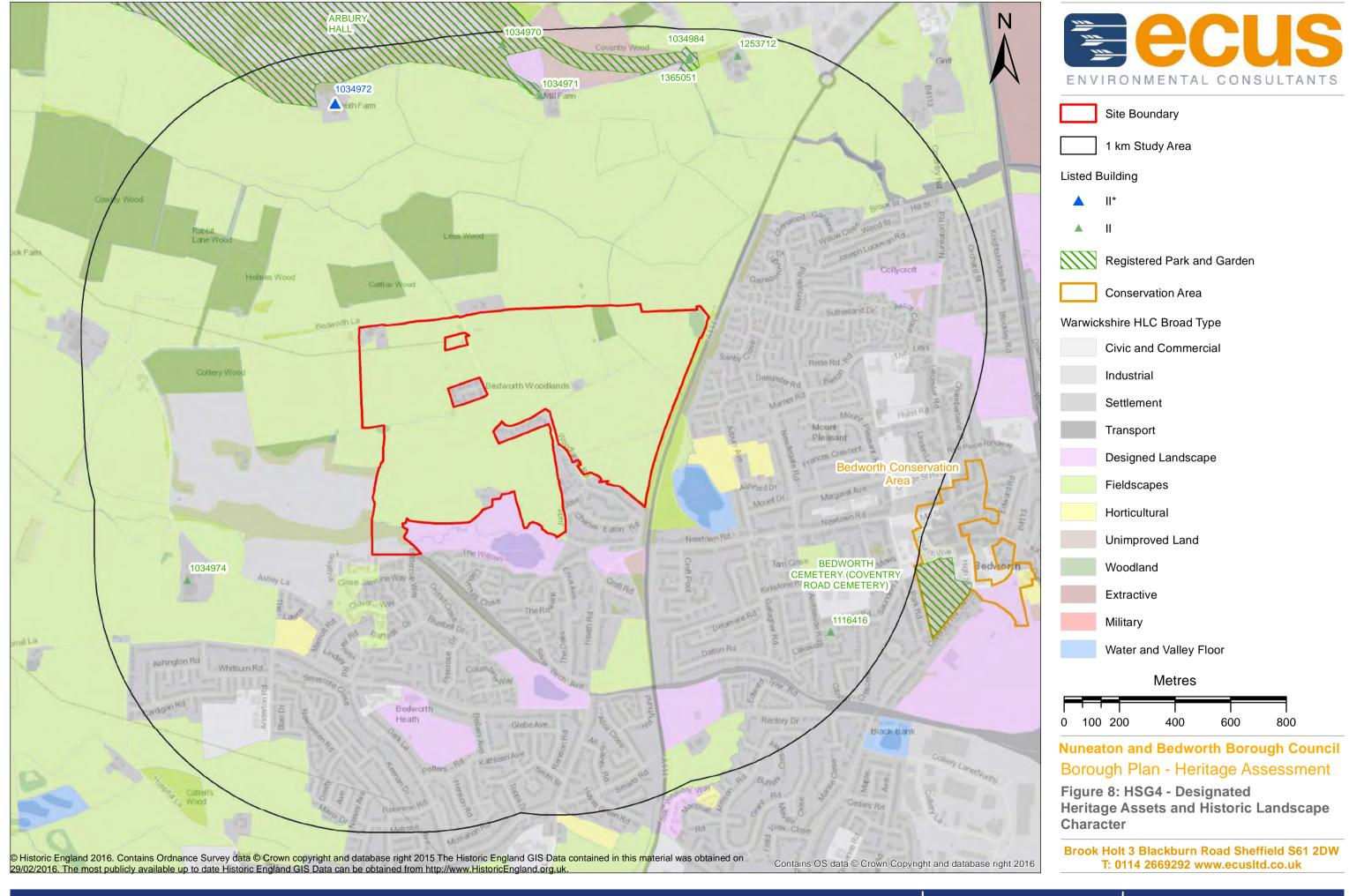
Metres 0 50100 200 300 400 500 600

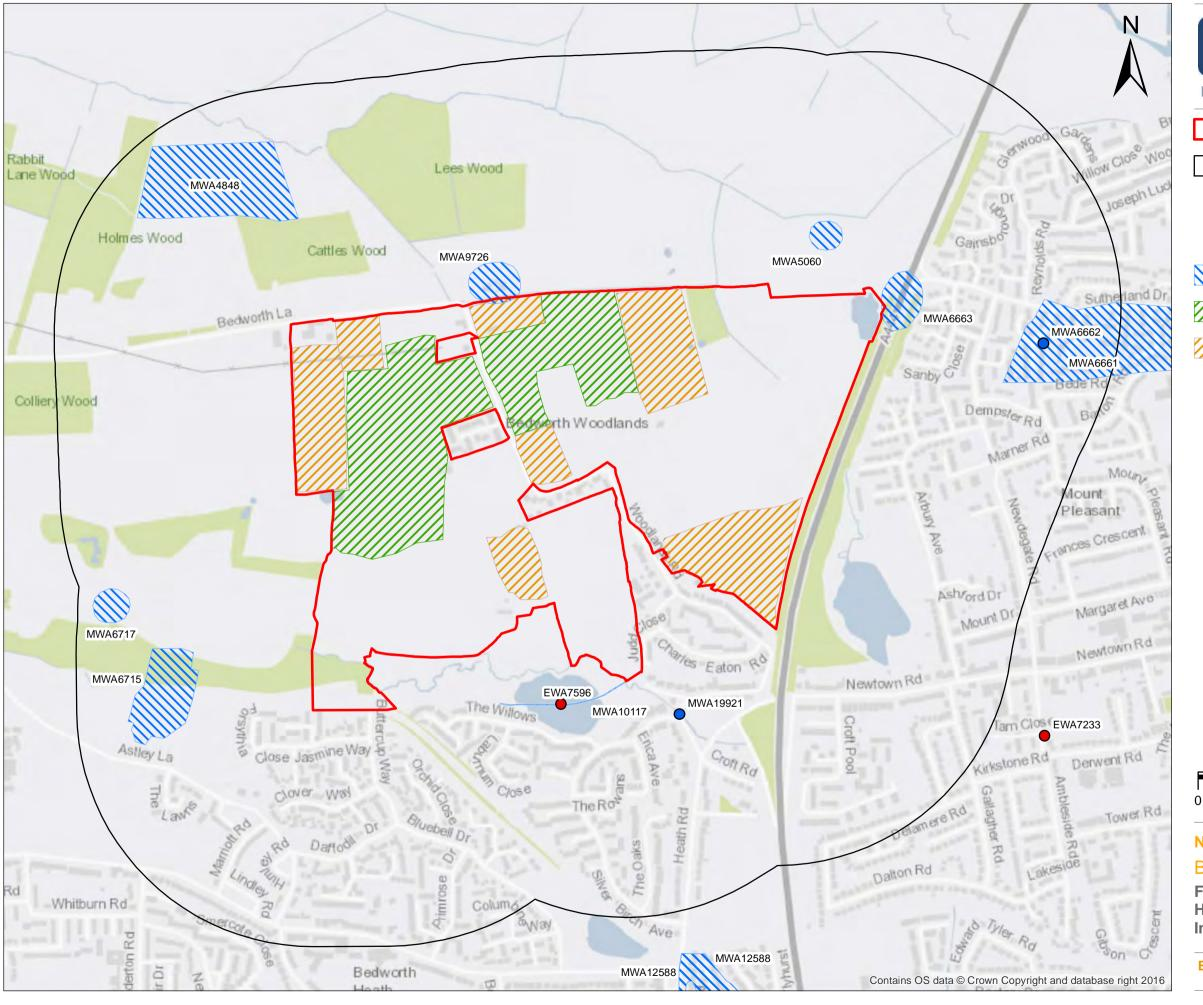
Nuneaton and Bedworth Borough Council Borough Plan - Heritage Assessment

Figure 5: HSG2 - Non-designated **Heritage Assets and Archaeological Investigations**











500 m Study Area

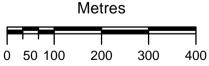
Archaeological Investigation

Heritage Asset Point

Heritage Asset Region

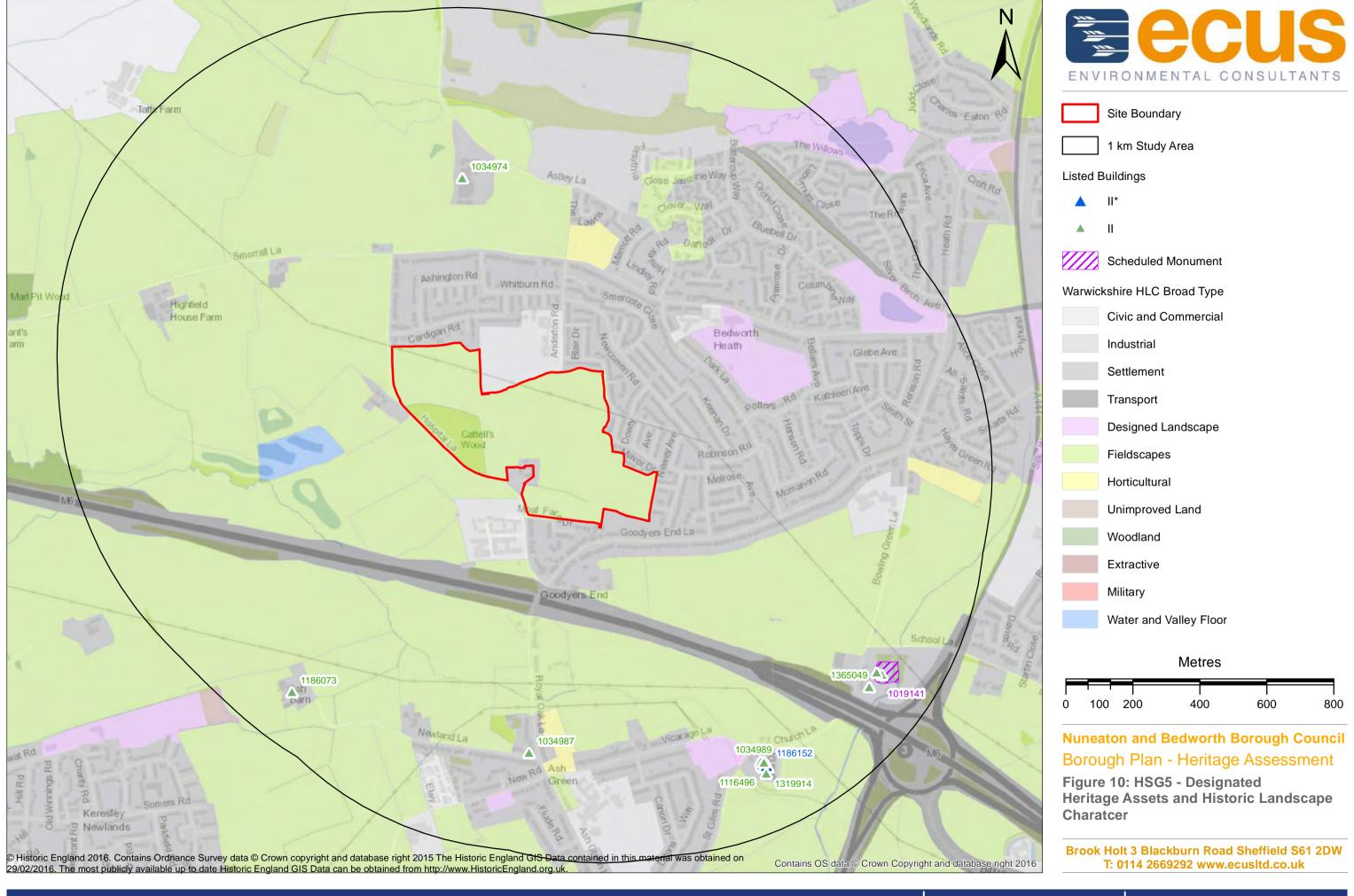
Area of Ridge and Furrow

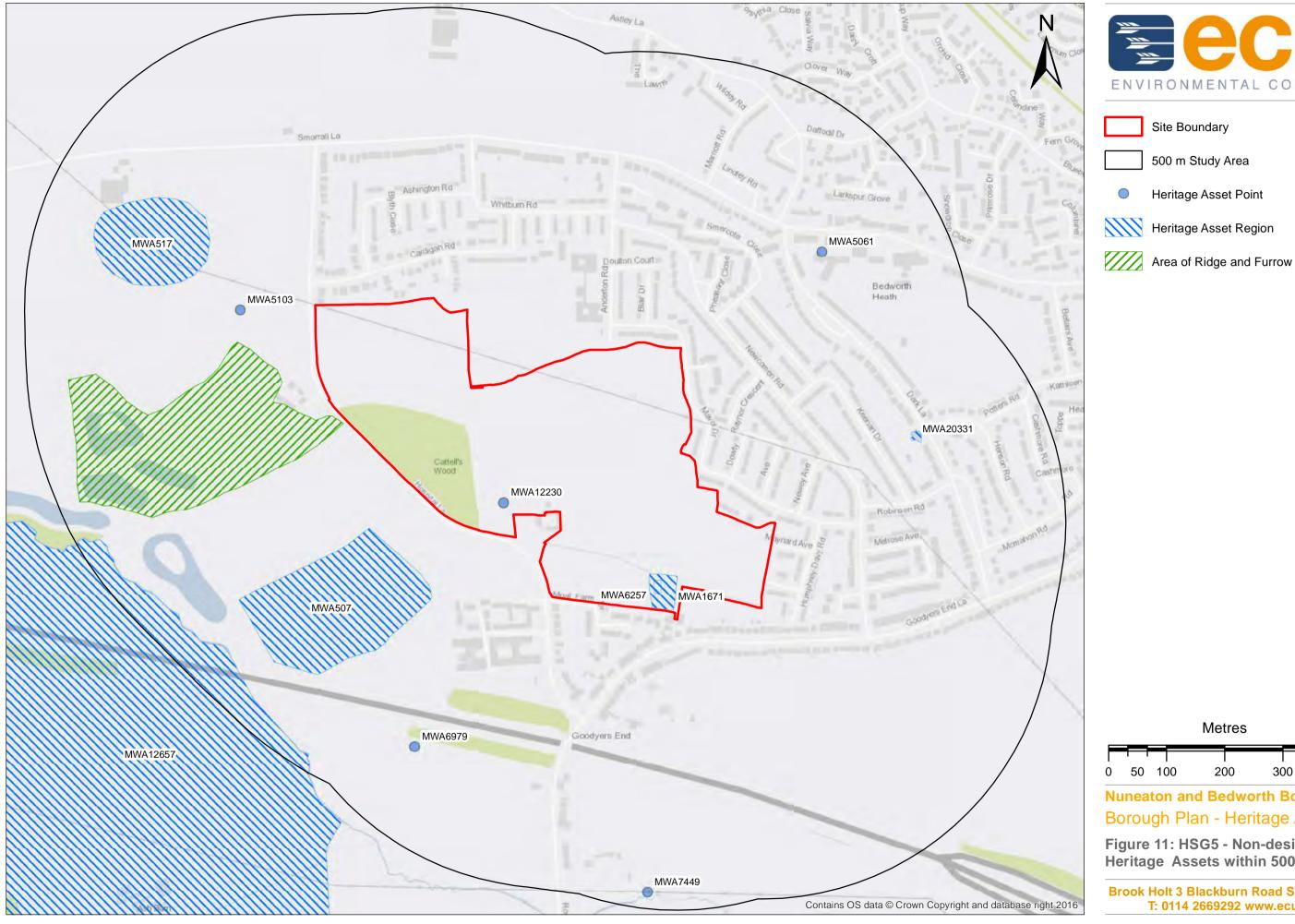
Well Preserved Ridge and Furrow




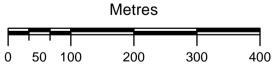
Nuneaton and Bedworth Borough Council
Borough Plan - Heritage Assessment

Figure 9: HSG4 - Non-designated Heritage Assets and Archaeological Investigations



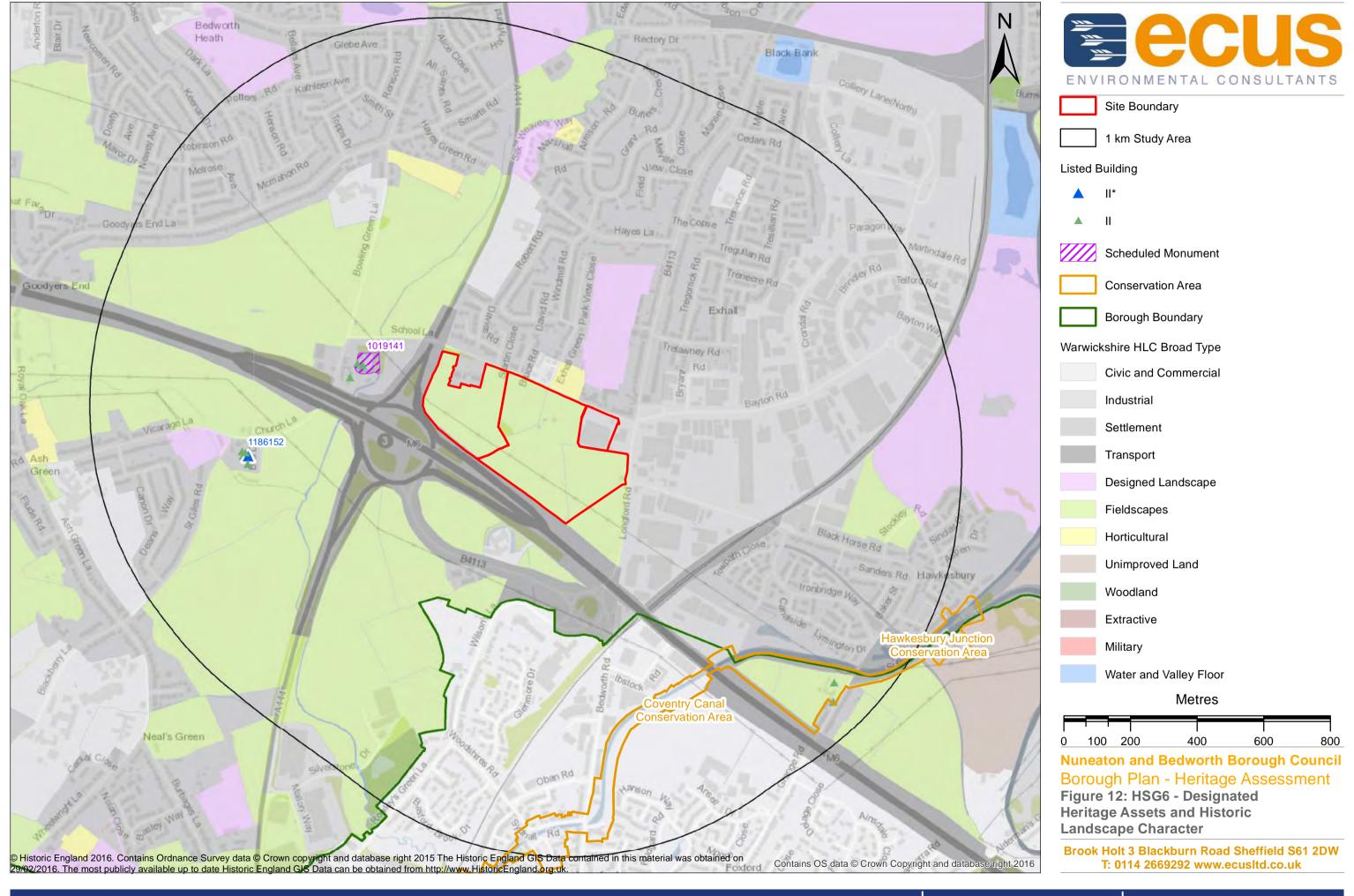


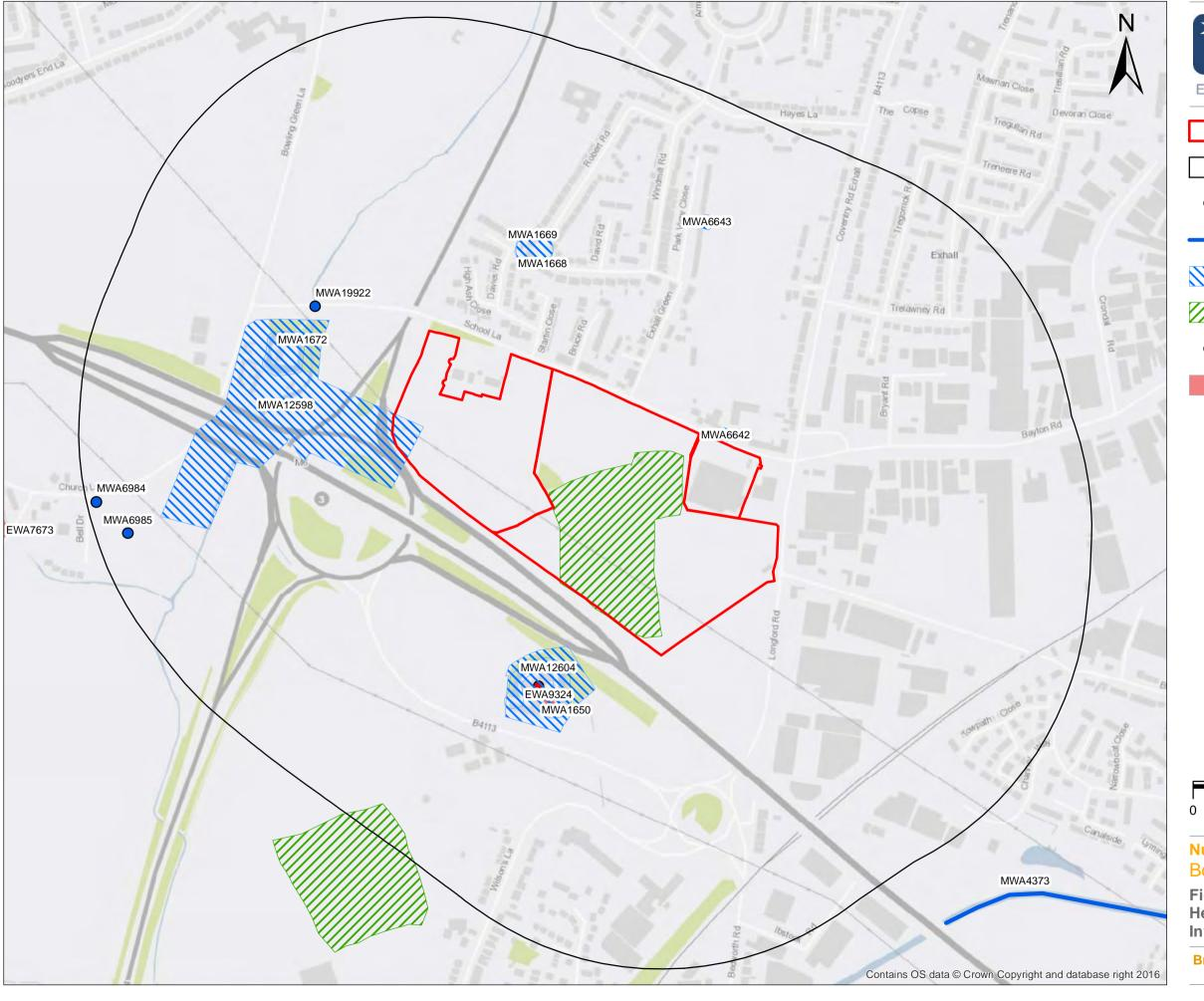




Nuneaton and Bedworth Borough Council Borough Plan - Heritage Assessment

Figure 11: HSG5 - Non-designated Heritage Assets within 500 m







500 m Study Area

Heritage Asset Point

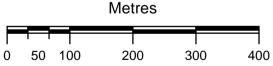
Heritage Asset Linear feature

Heritage Asset Region

Area of Ridge and Furrow

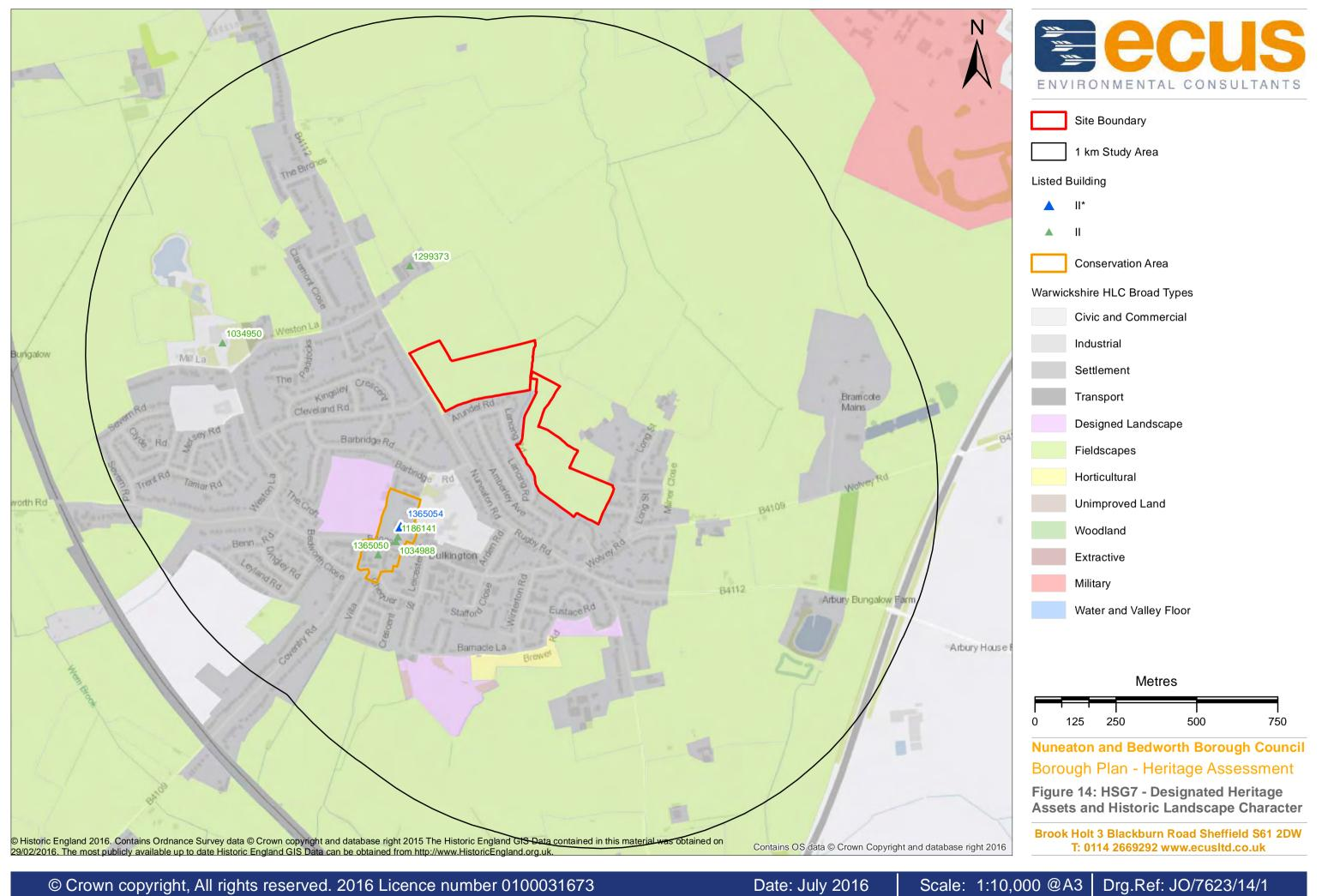
Archaeological Investigation

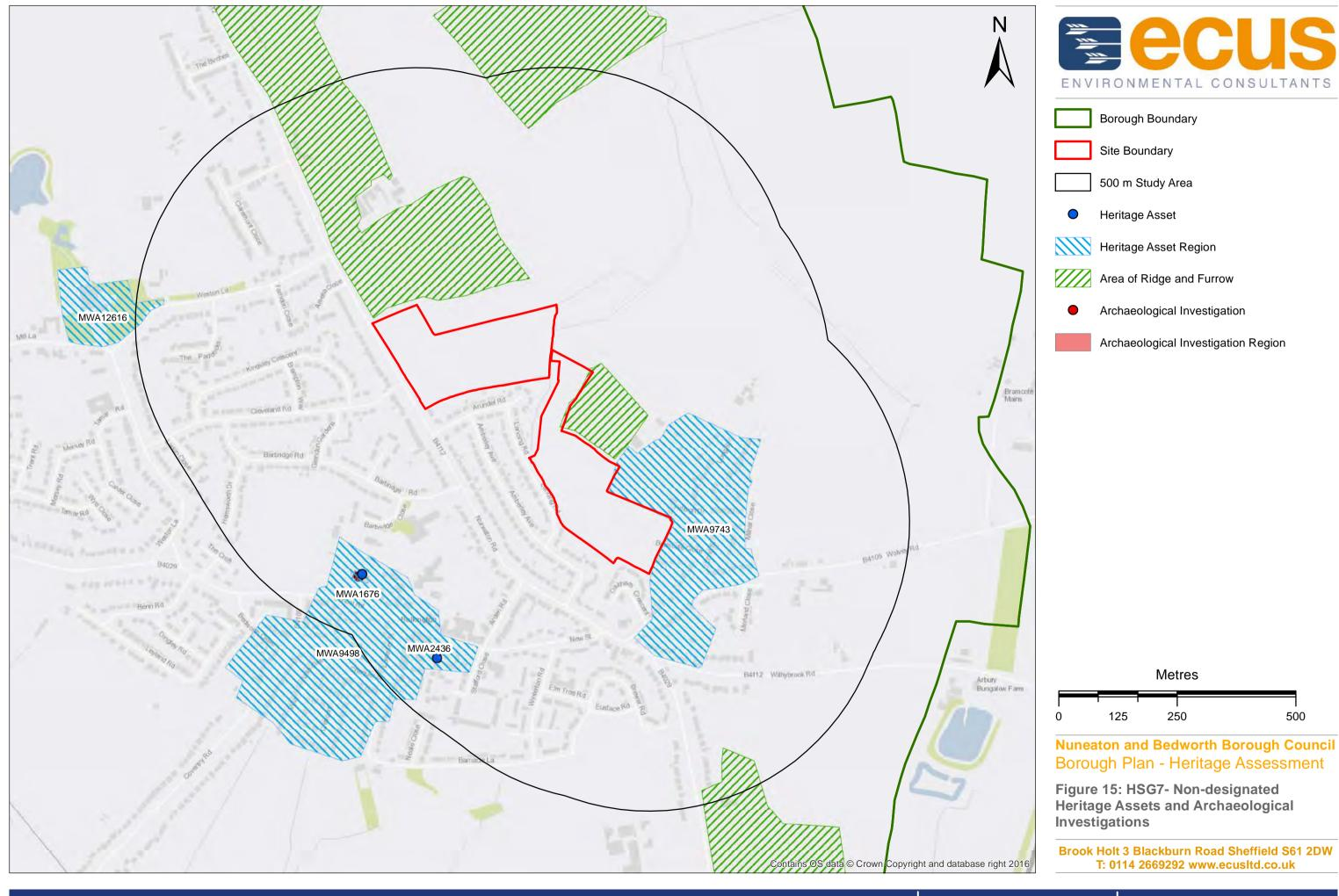
Archaeological Investigation Region



Nuneaton and Bedworth Borough Council Borough Plan - Heritage Assessment

Figure 13: HSG6 - Non-designated **Heritage Assets and Archaeological** Investigations

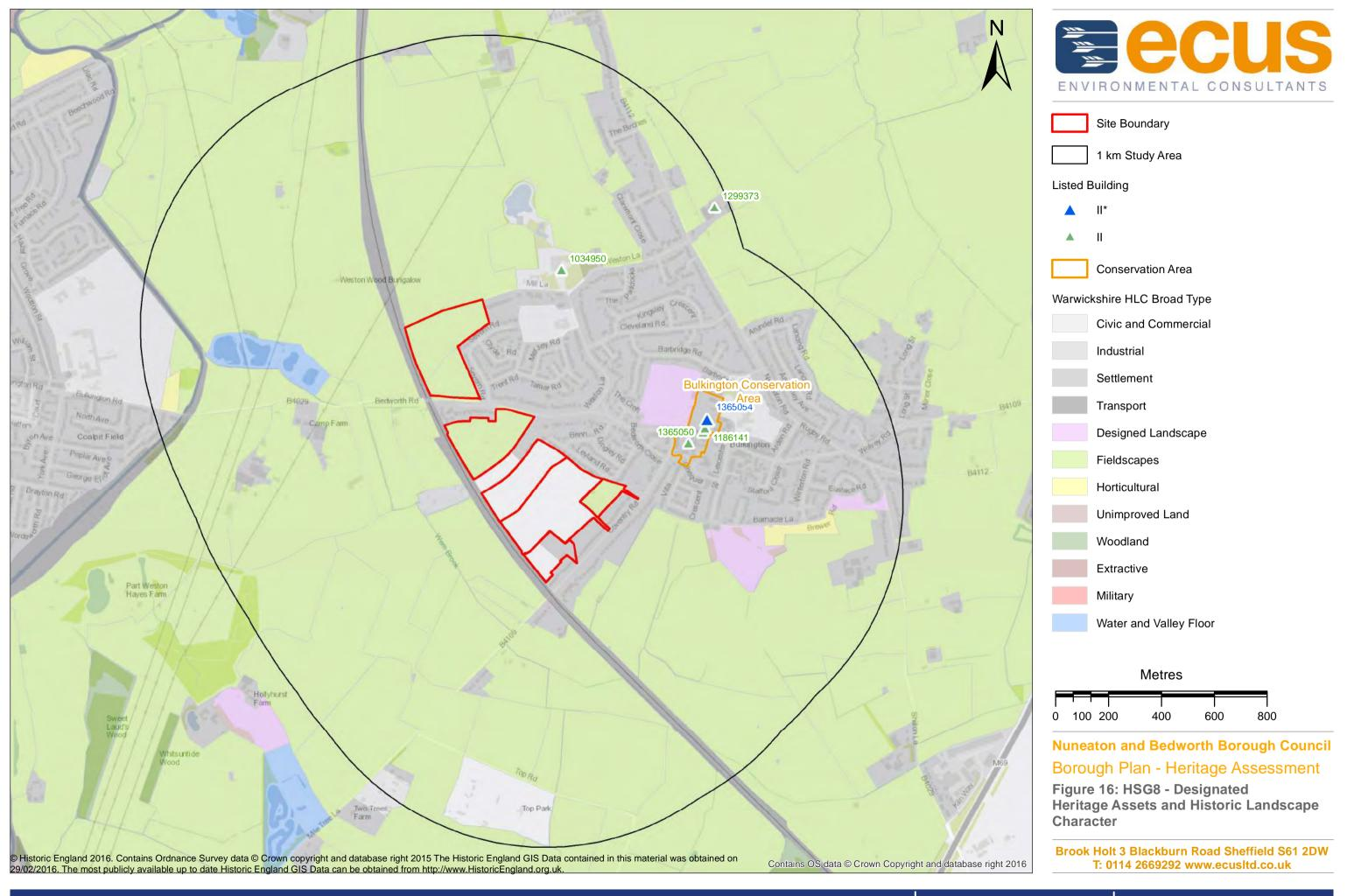




Metres

250

500







500 m Study Area

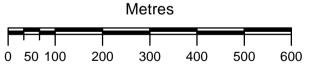
Heritage Asset Point

Heritage Asset Region

Ridge and Furrow

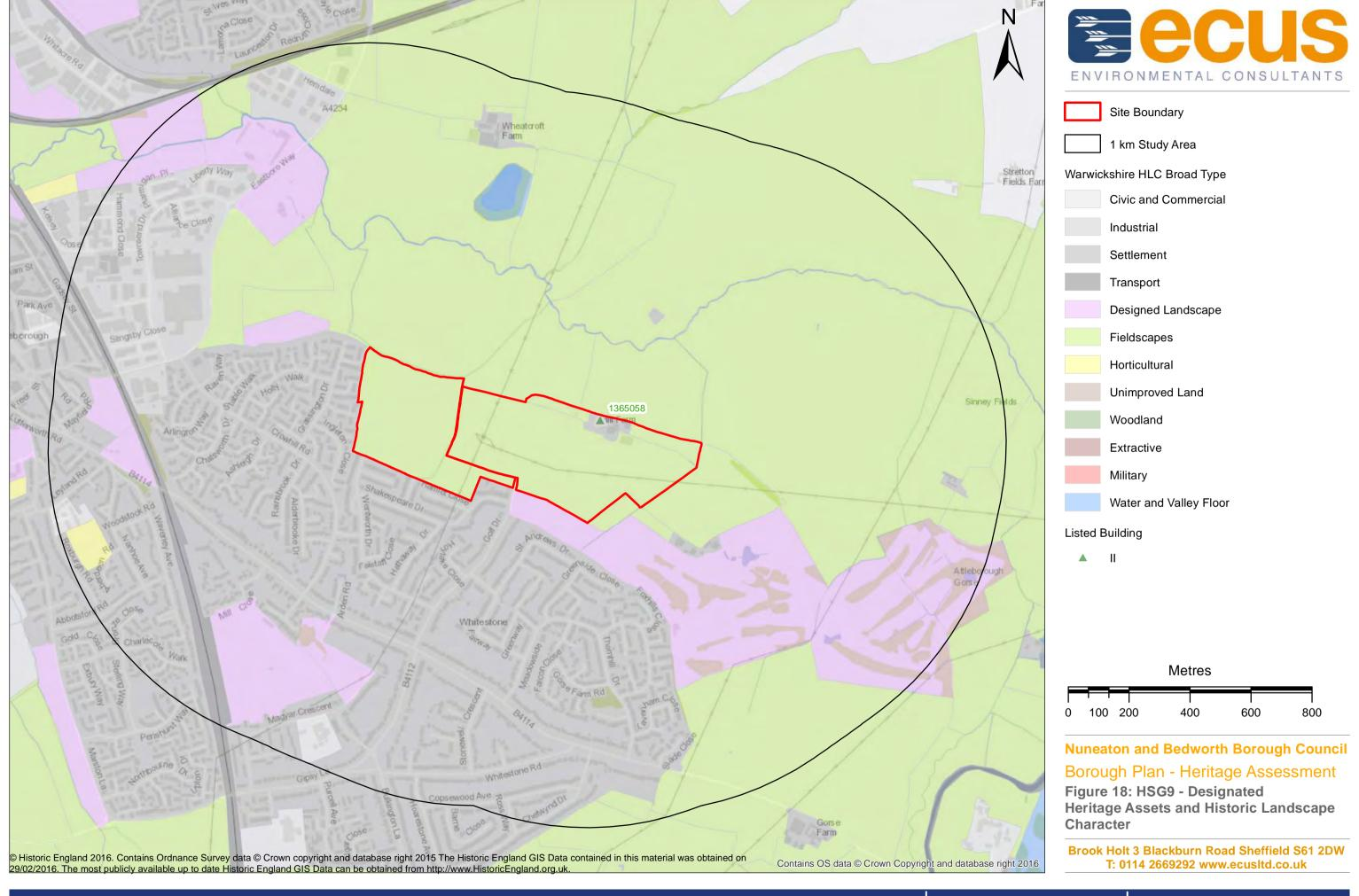
Archaeologcal Investigation

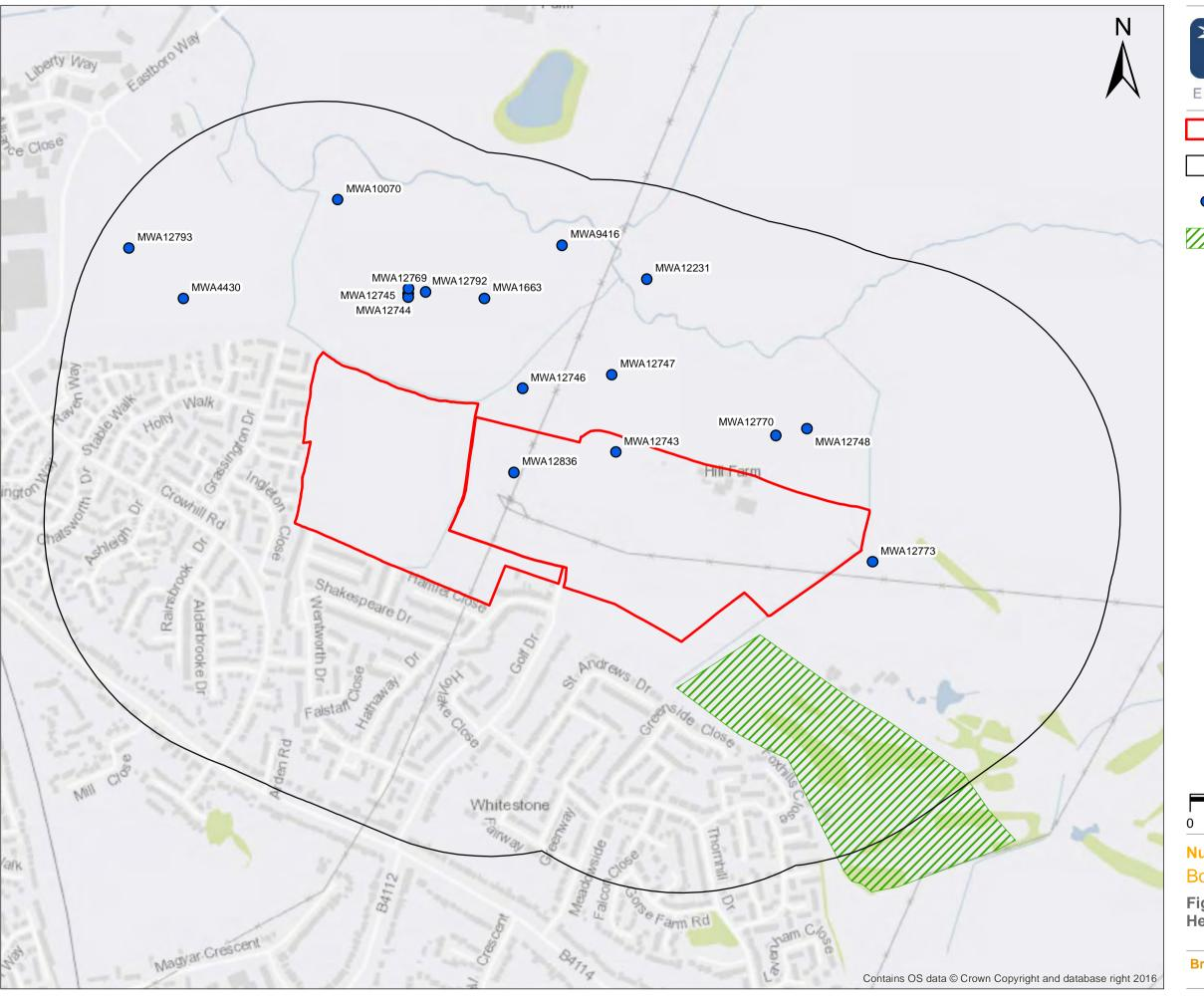
Archaeological Investigations Region



Nuneaton and Bedworth Borough Council Borough Plan - Heritage Assessment

Figure 17: HSG6 - Non-designated **Heritage Assets and Archaeological** Investigations







500 m Study Area

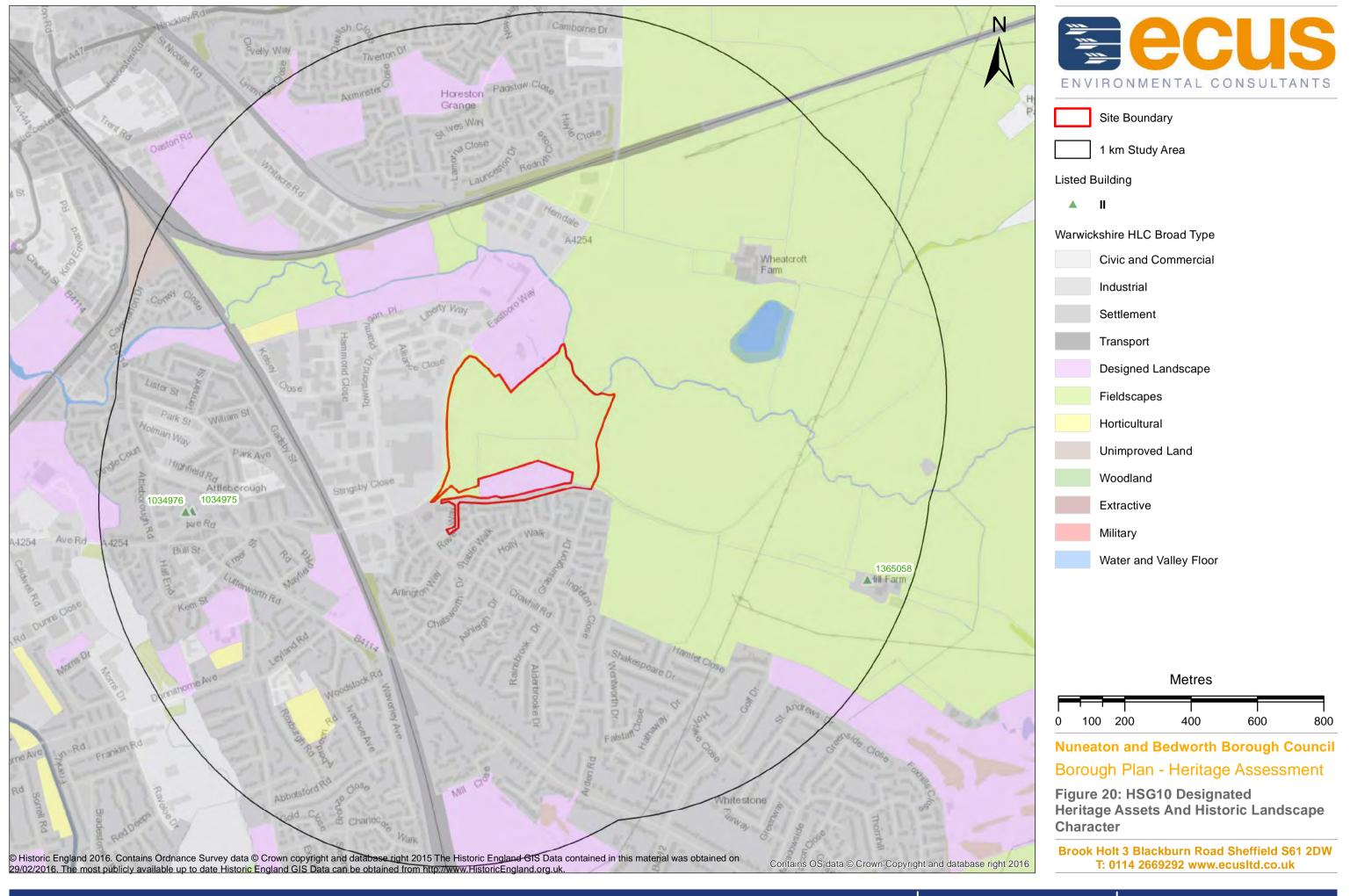
Heritage Asset Point

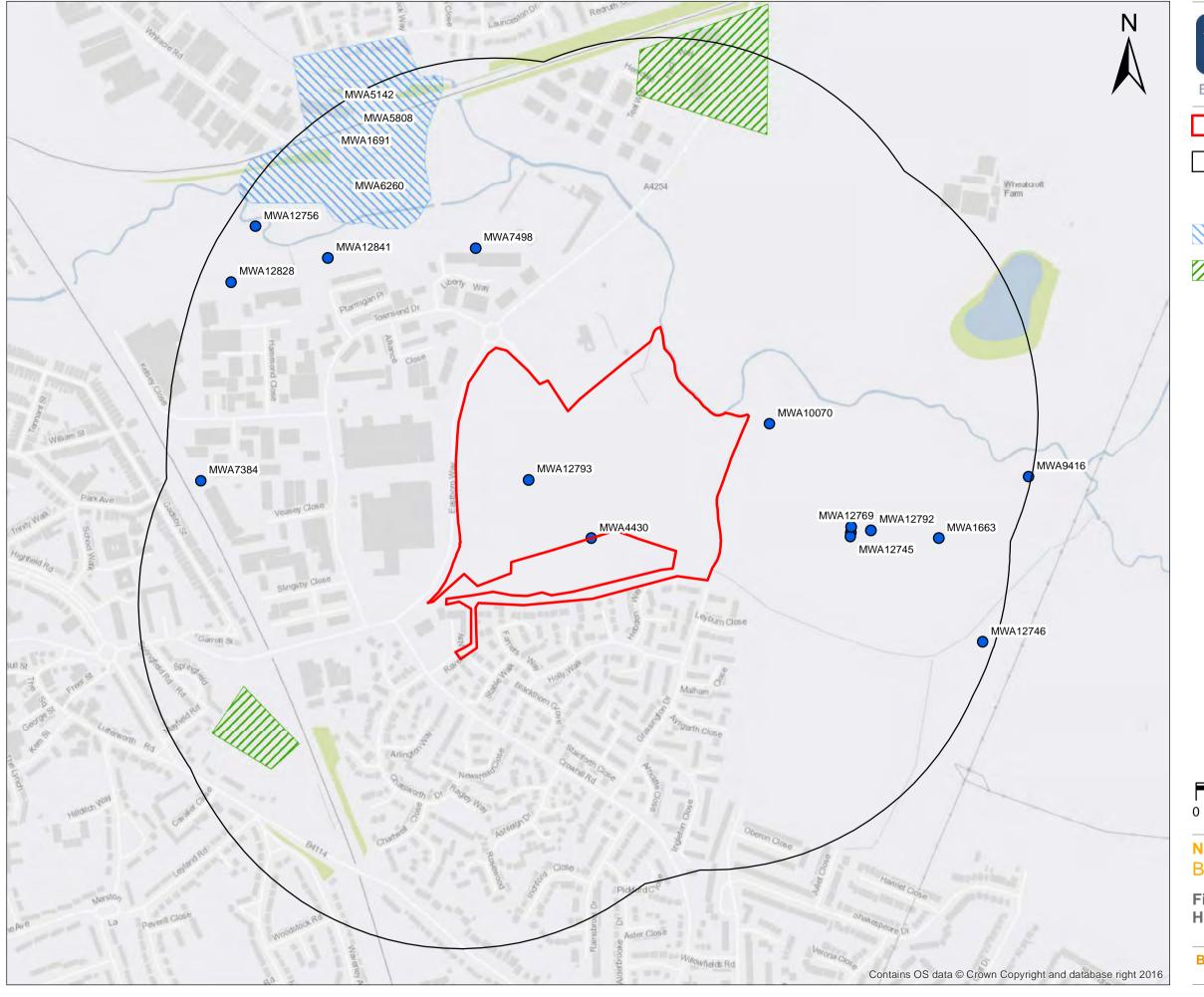
Area of Ridge and Furrow


Metres 0 50 100 200 300 400

Nuneaton and Bedworth Borough Council Borough Plan - Heritage Assessment

Figure 19: HSG9 - Non-designated Heritage Assets within 500 m

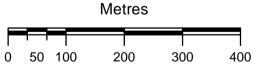






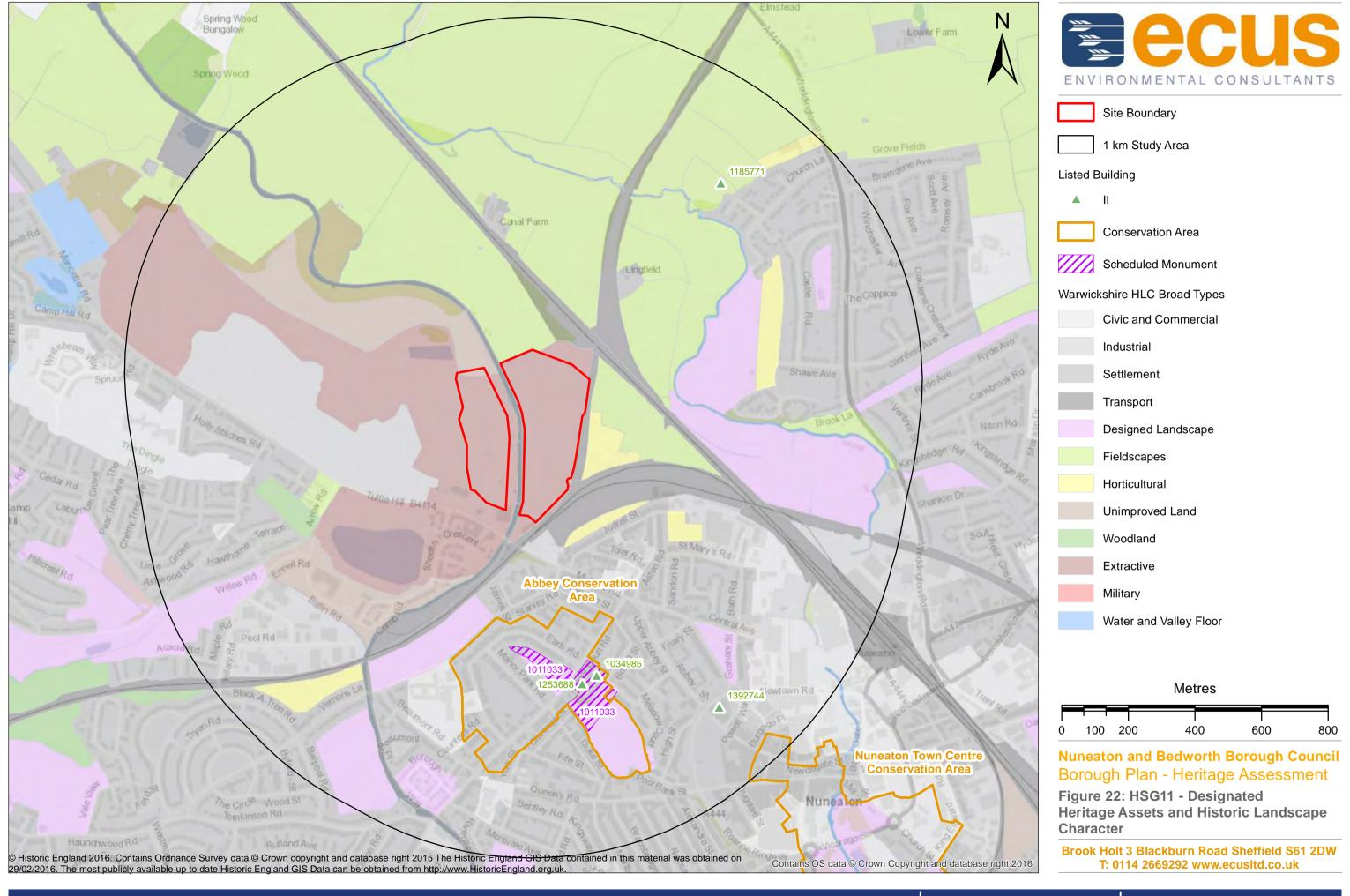
Heritage Asset Region

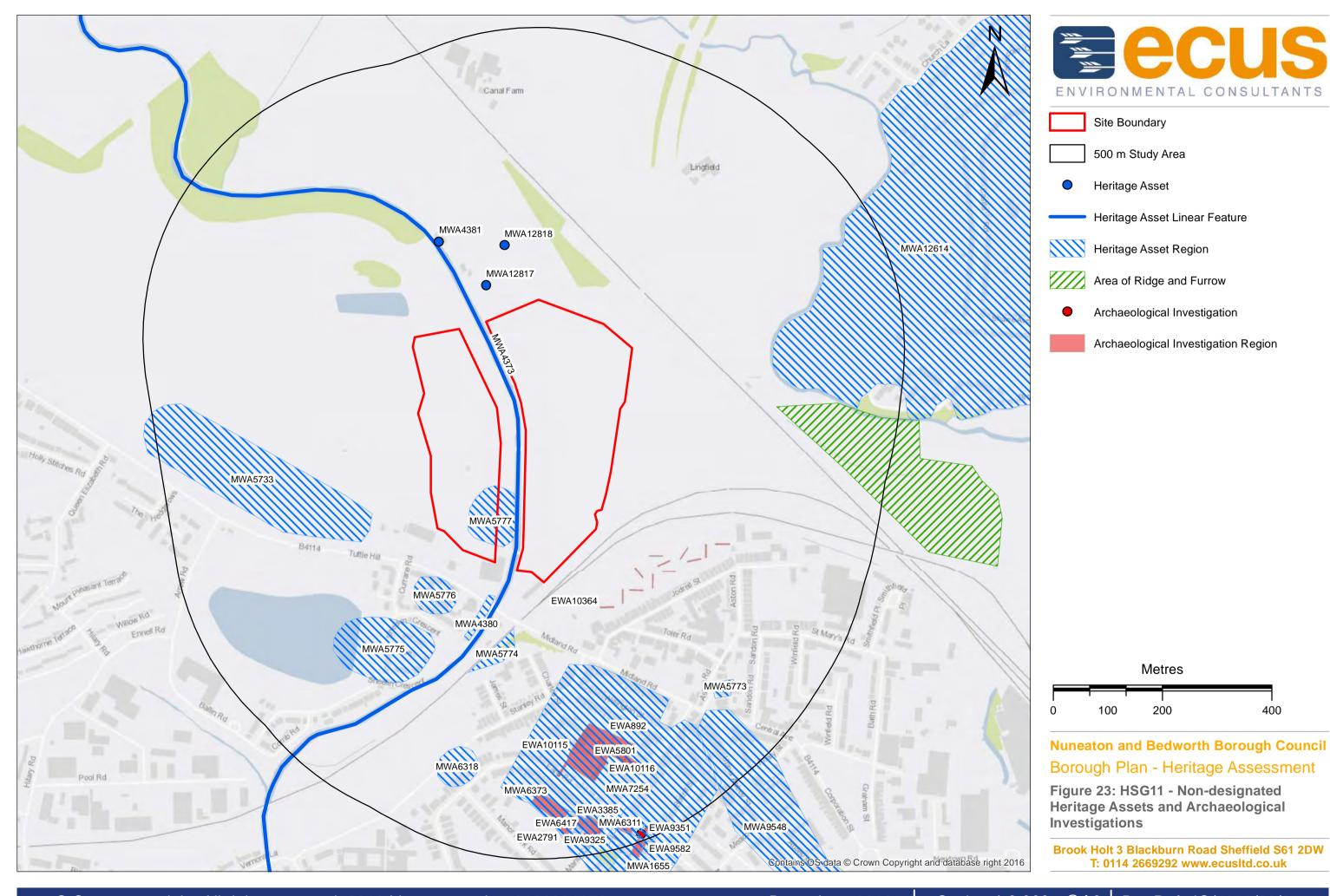
Area of Ridge and Furrow



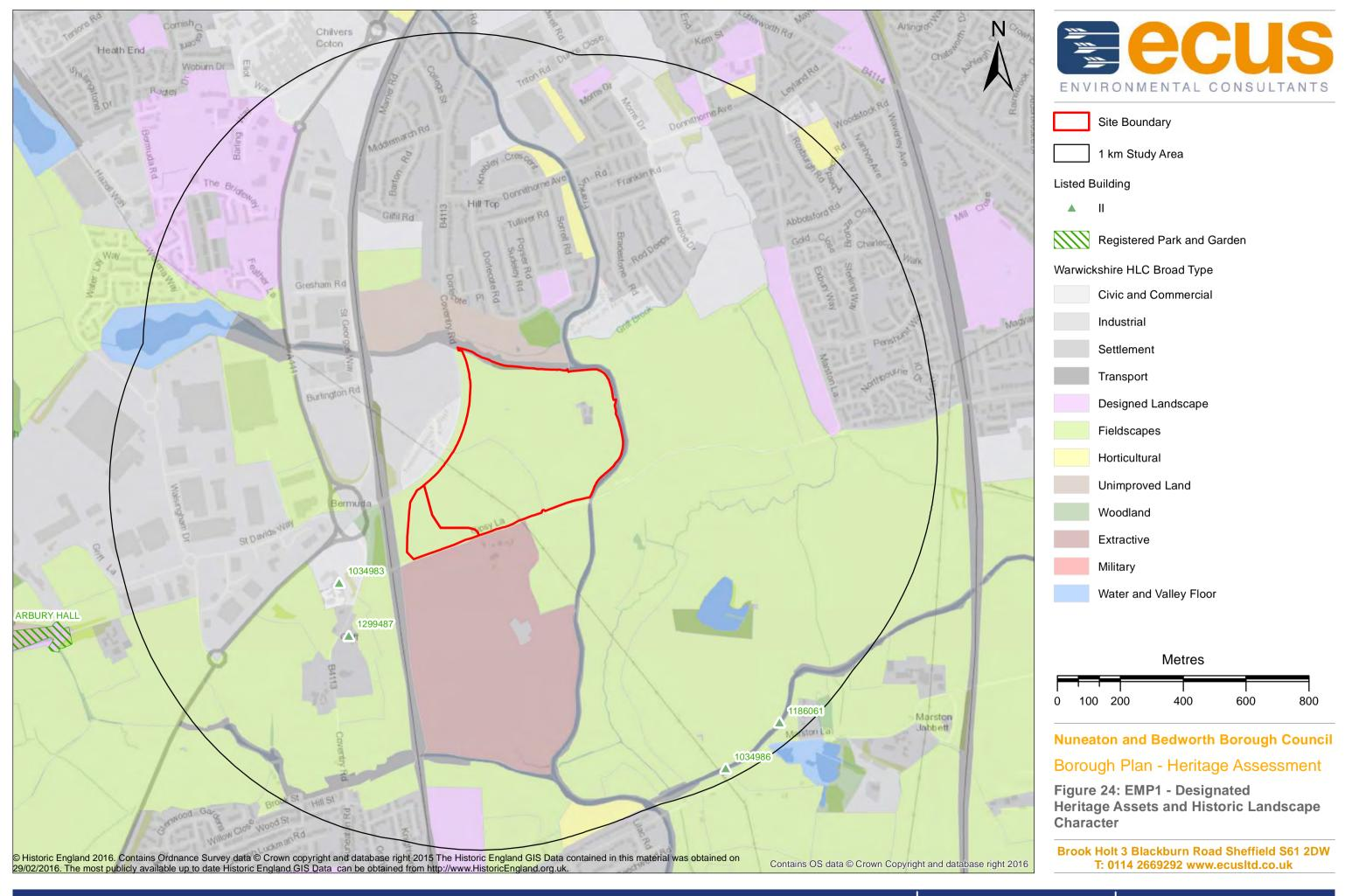
Nuneaton and Bedworth Borough Council Borough Plan - Heritage Assessment

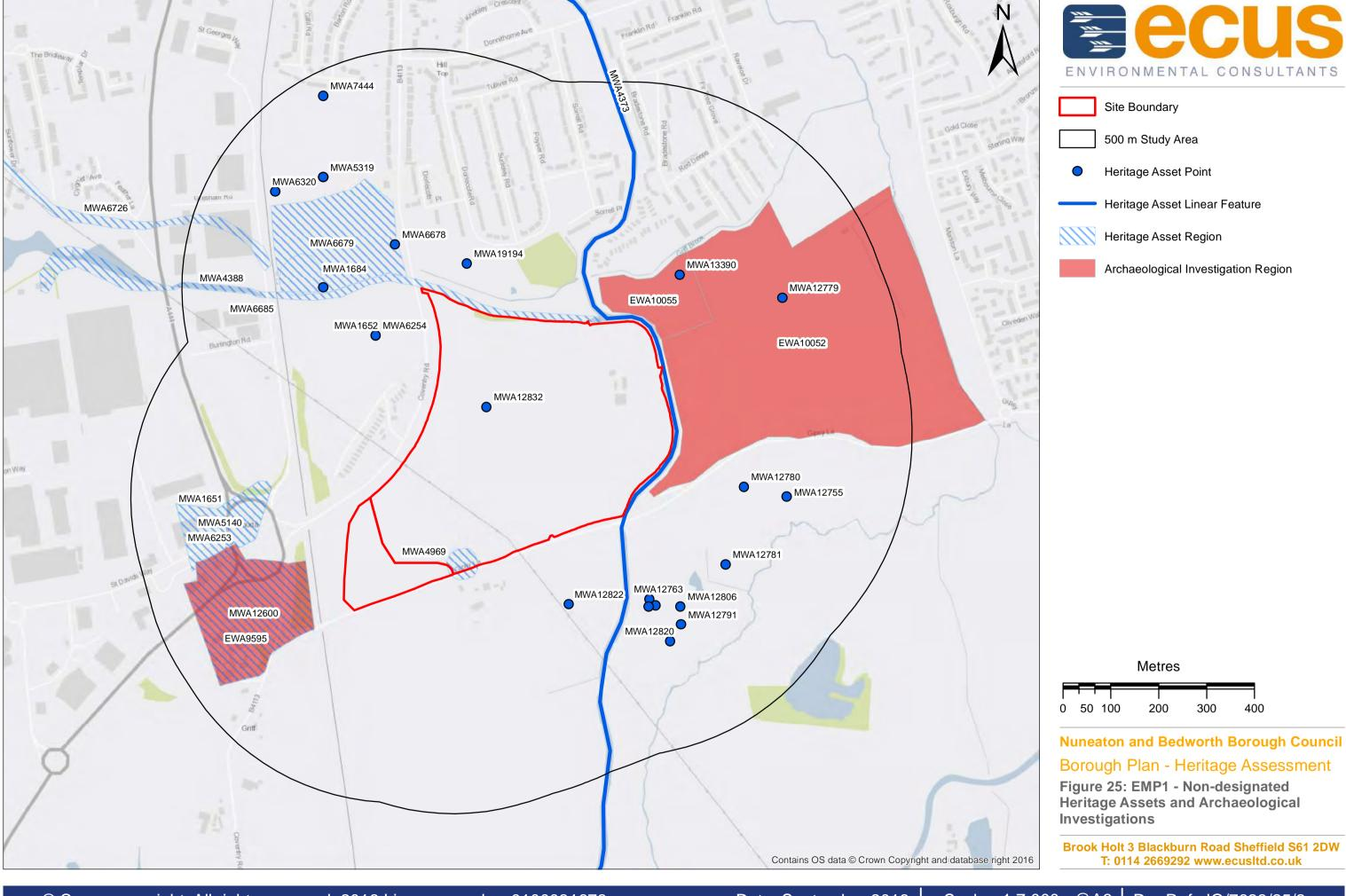
Figure 21: HSG10 Non-designated Heritage Assets within 500 m

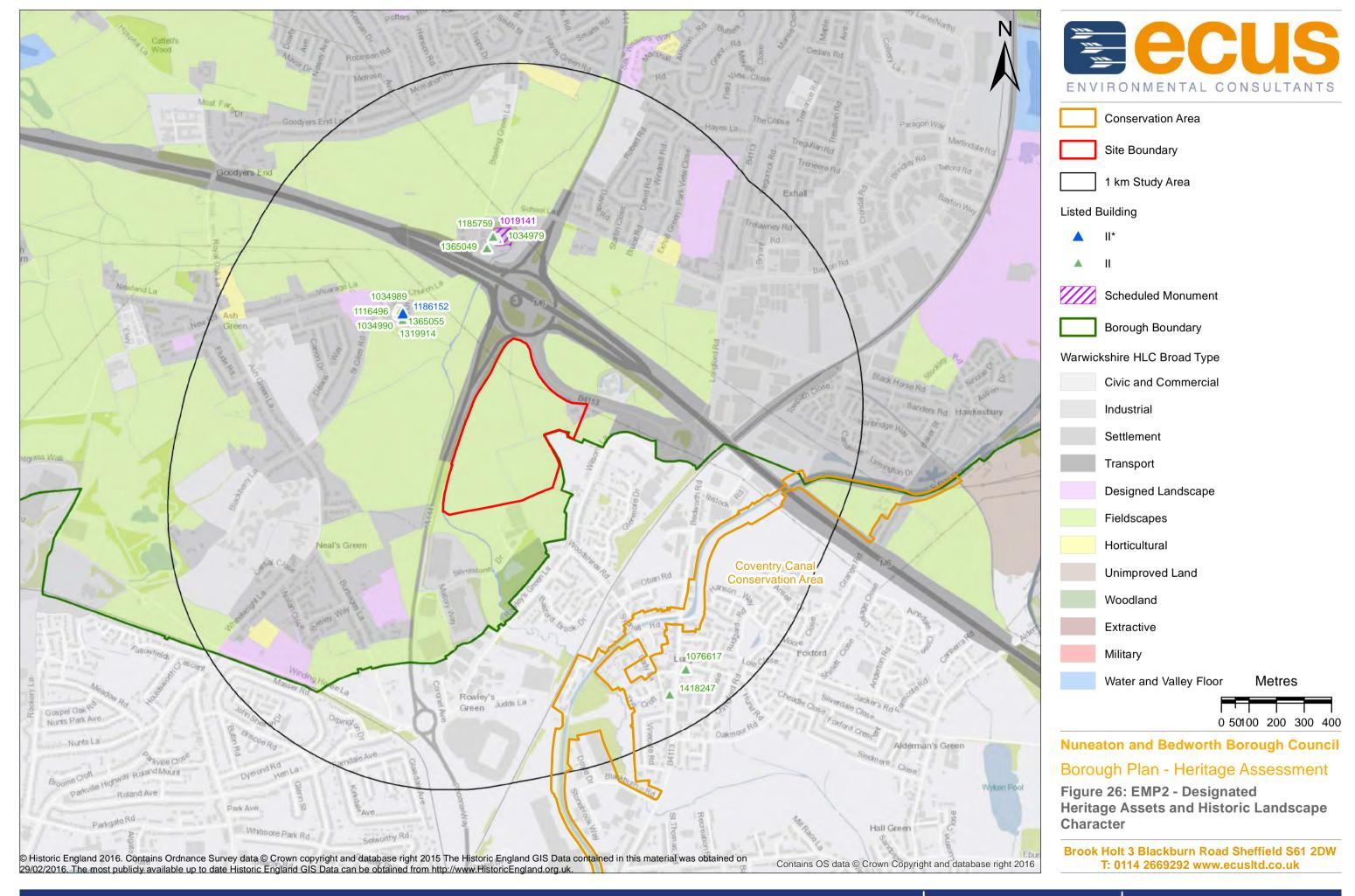


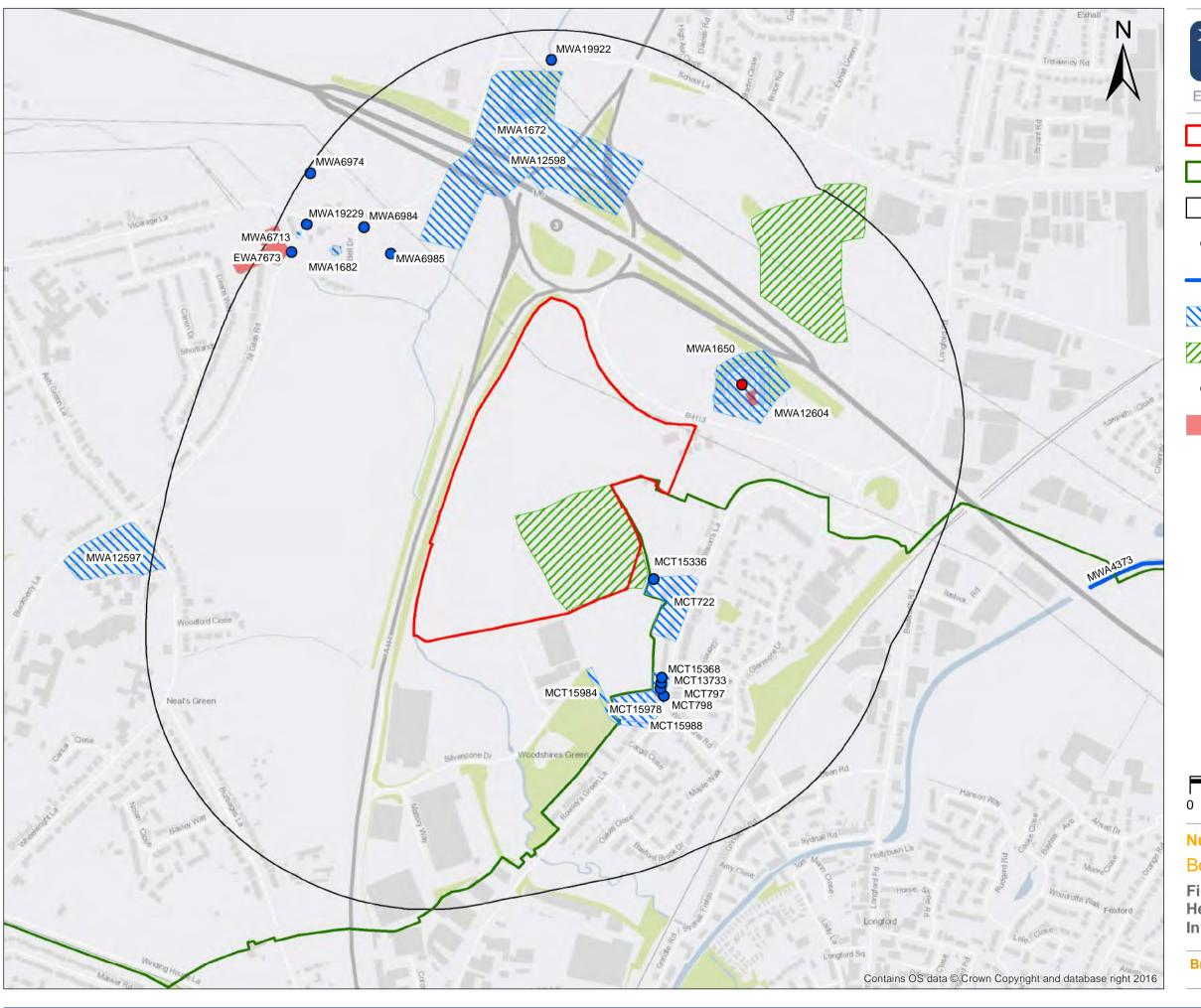


400











Borough Bondary

500 m Study Area

Heritage Asset Point

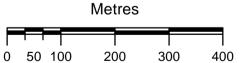
Heritage Asset Linear Feature

Heritage Asset Region

Area of Ridge and Furrow

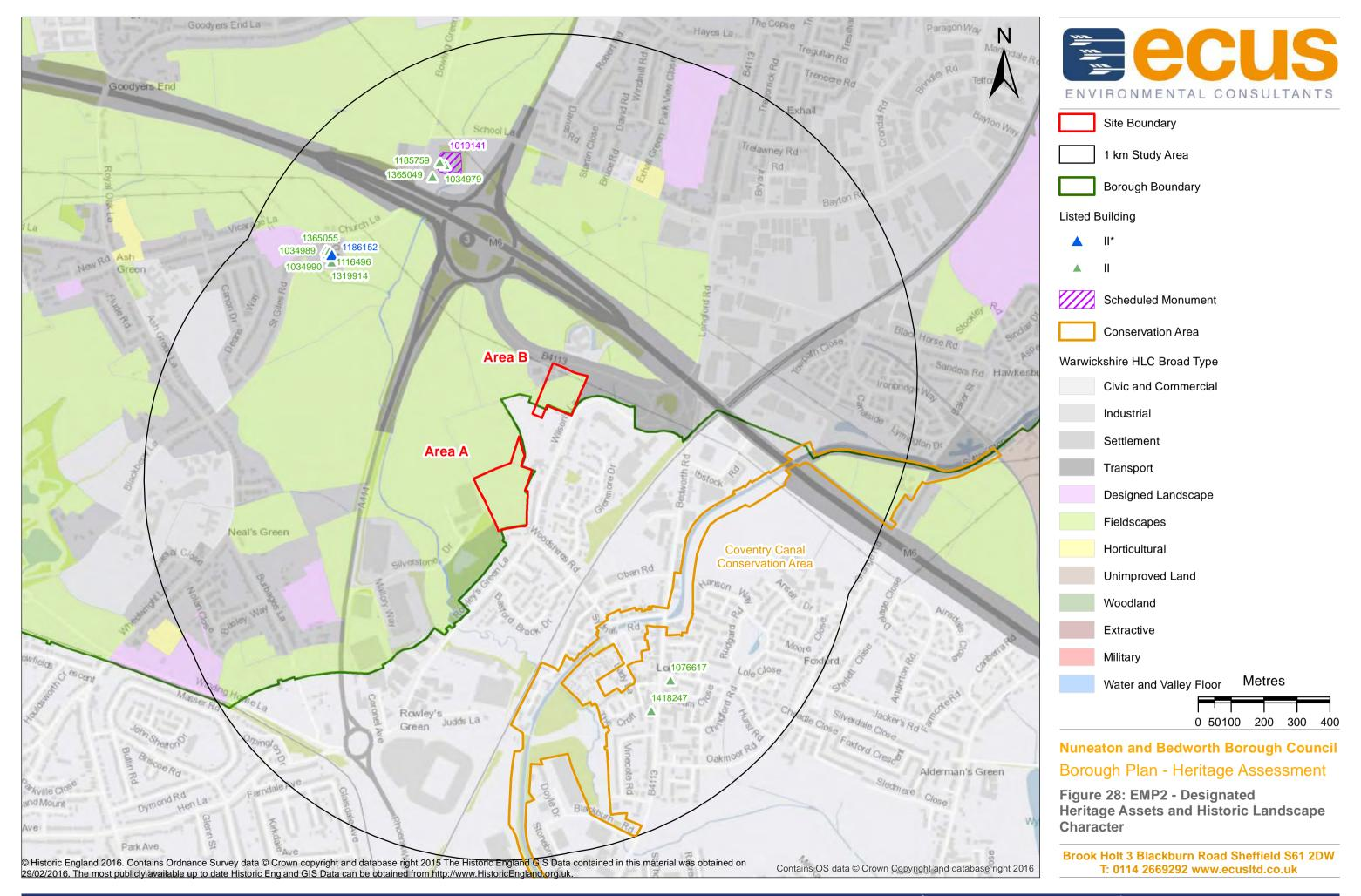
Archaeological Investigation

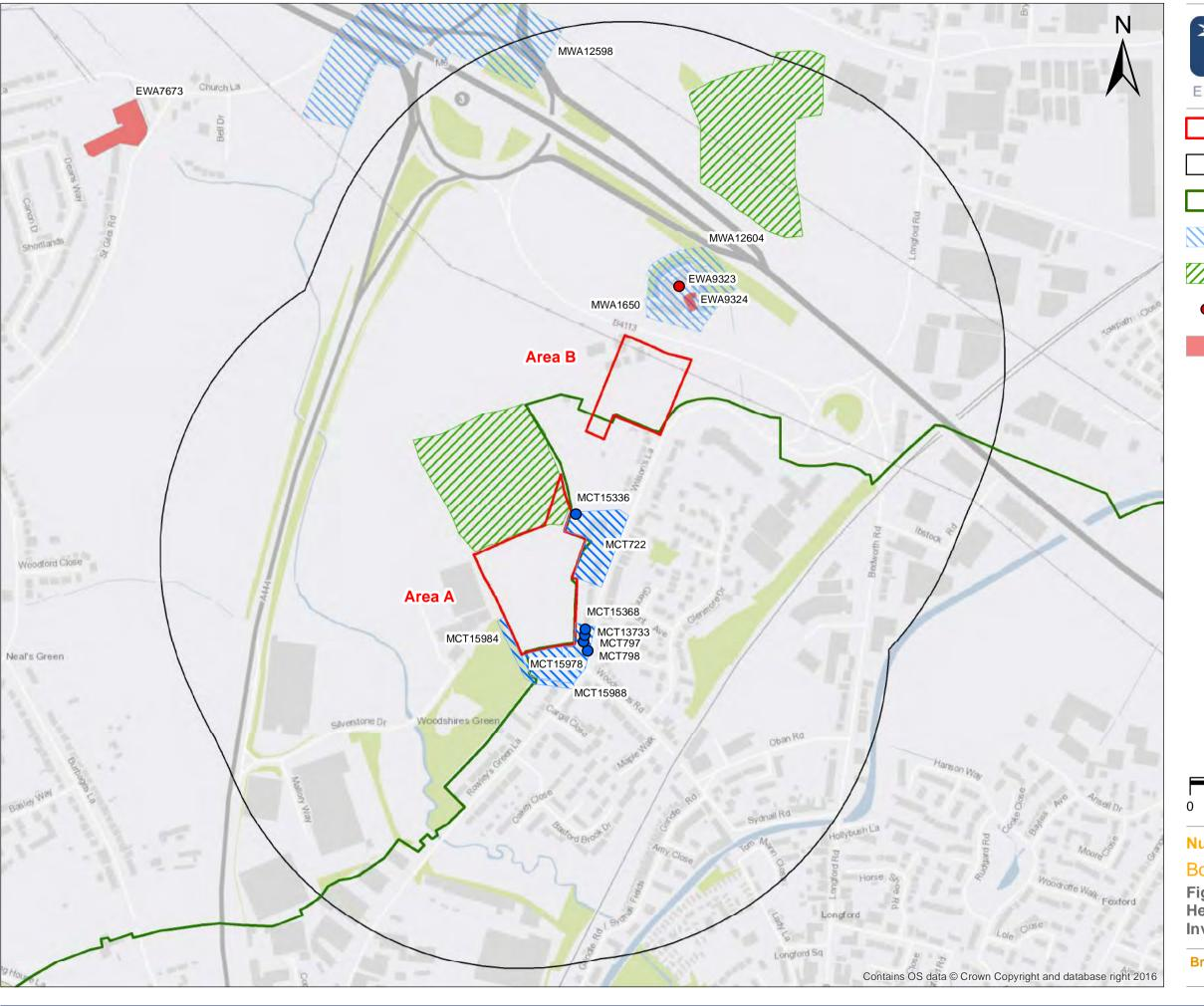
Archaeological Investigation Region



Nuneaton and Bedworth Borough Council Borough Plan - Heritage Assessment

Figure 27: EMP2 - Non-designated Heritage Assets and Archaeological Investigations







500 m Study Area

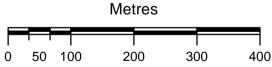
Borough Boundary

Heritage Asset Region

Area of Ridge and Furrow

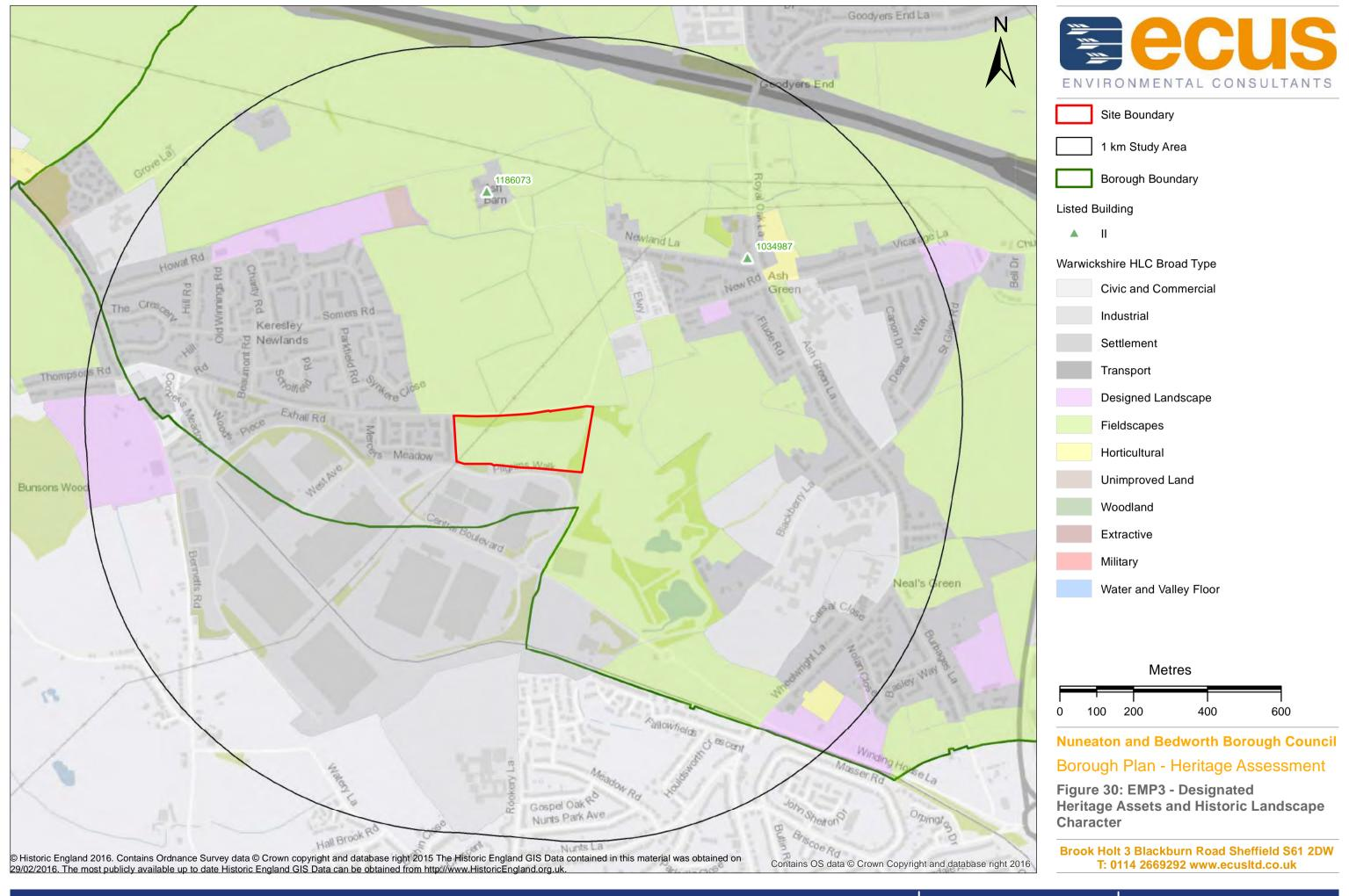
Archaeological Investigation

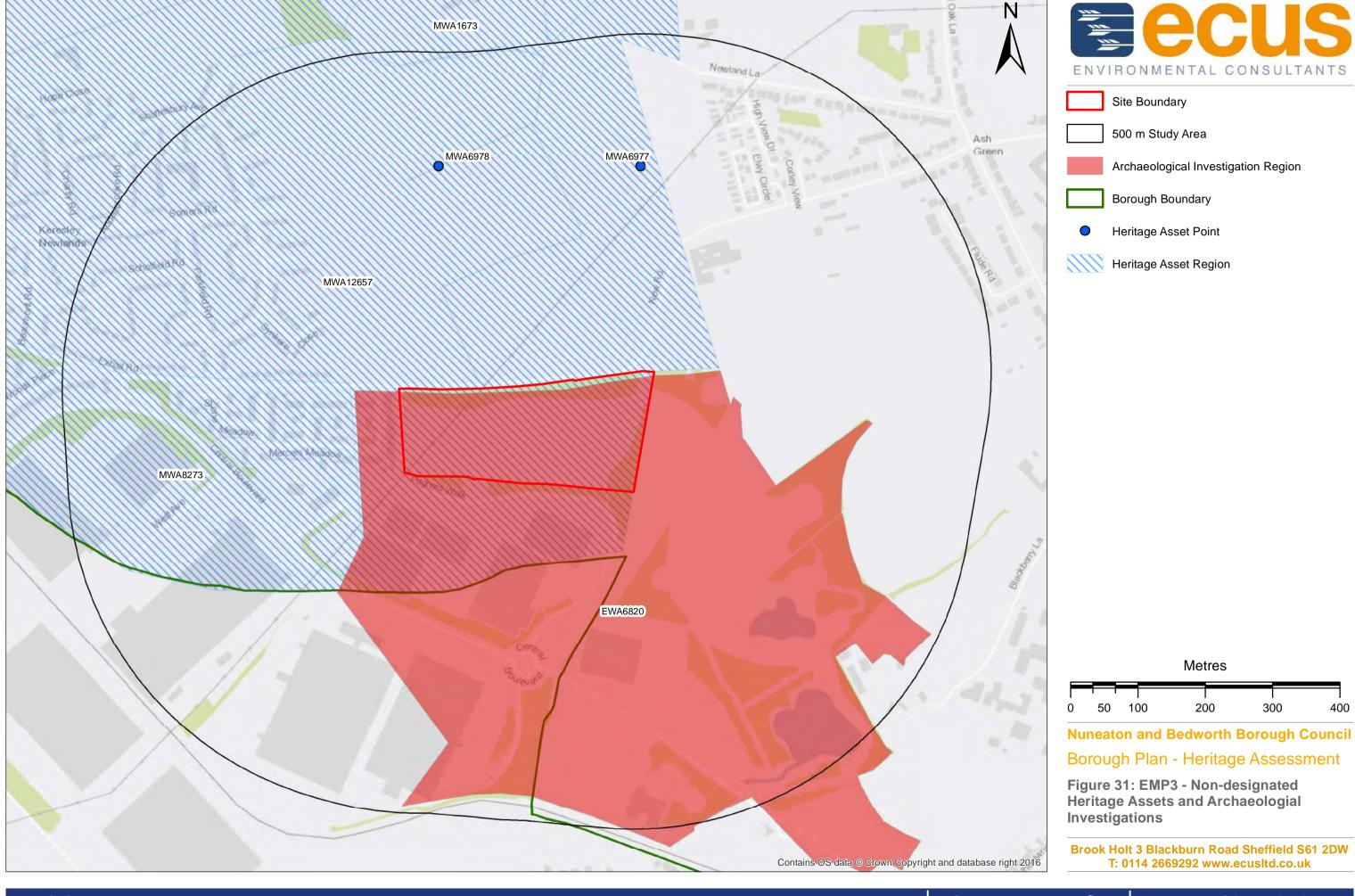
Archaeological Investigation Region

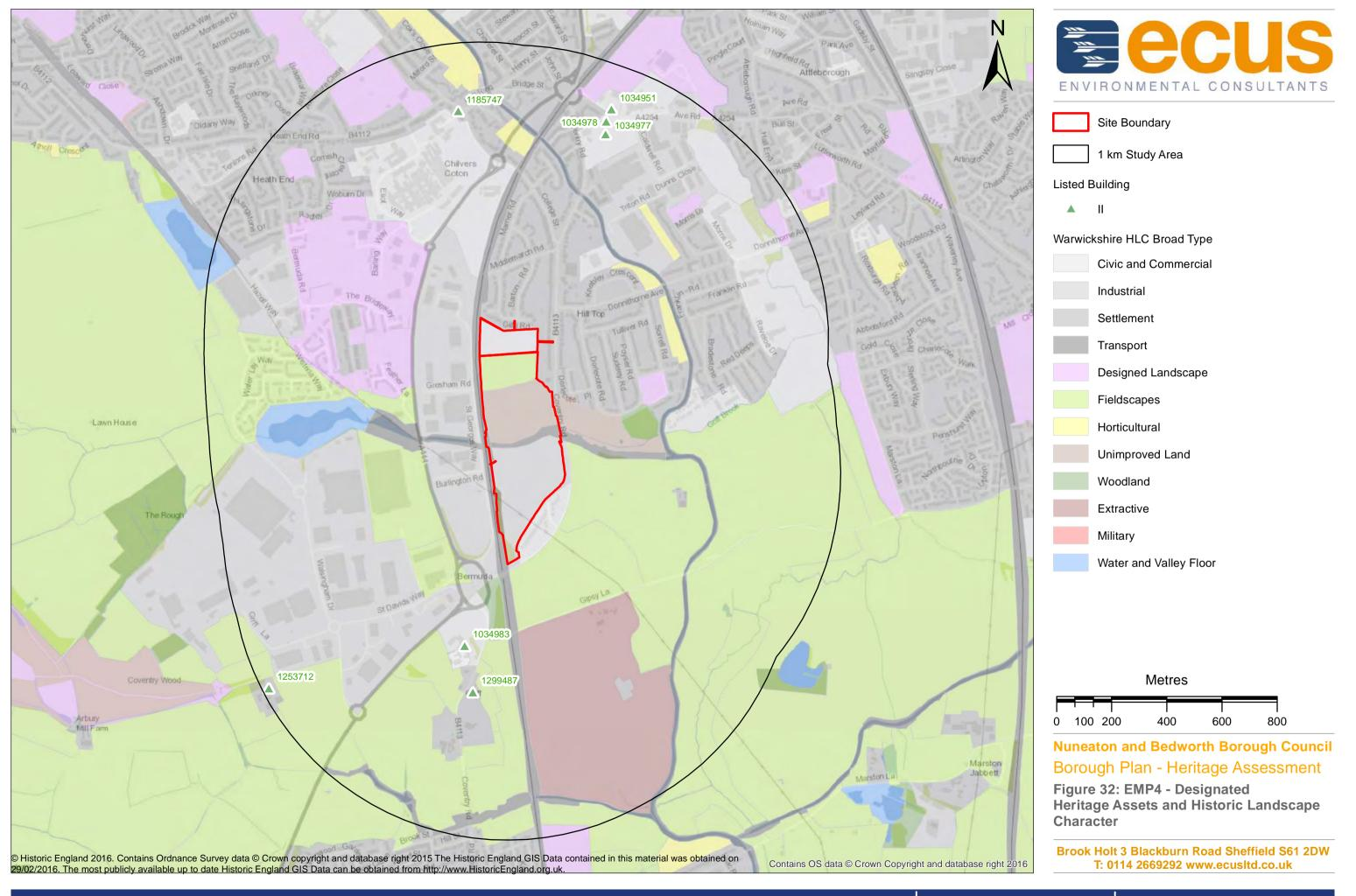


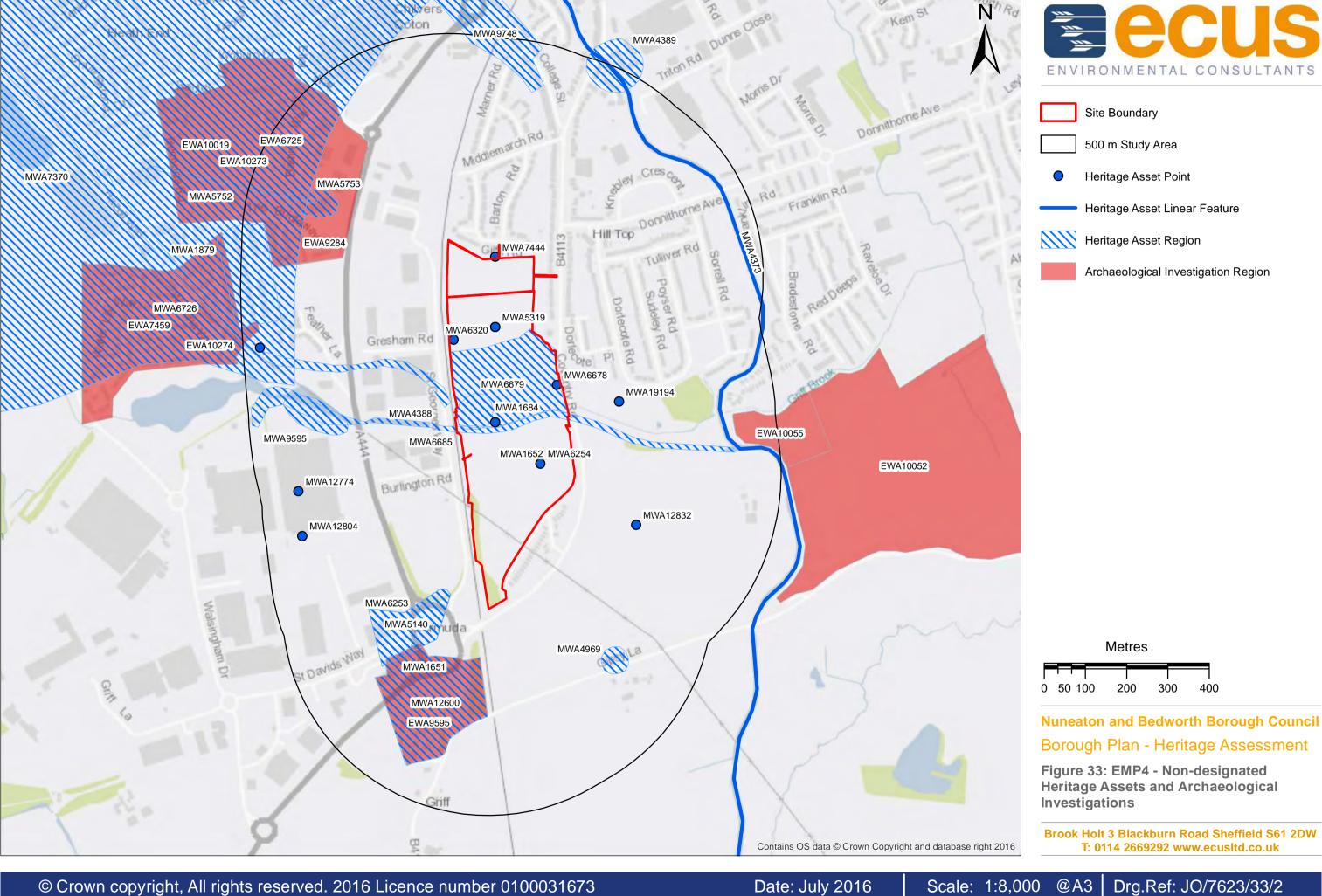
Nuneaton and Bedworth Borough Council Borough Plan - Heritage Assessment

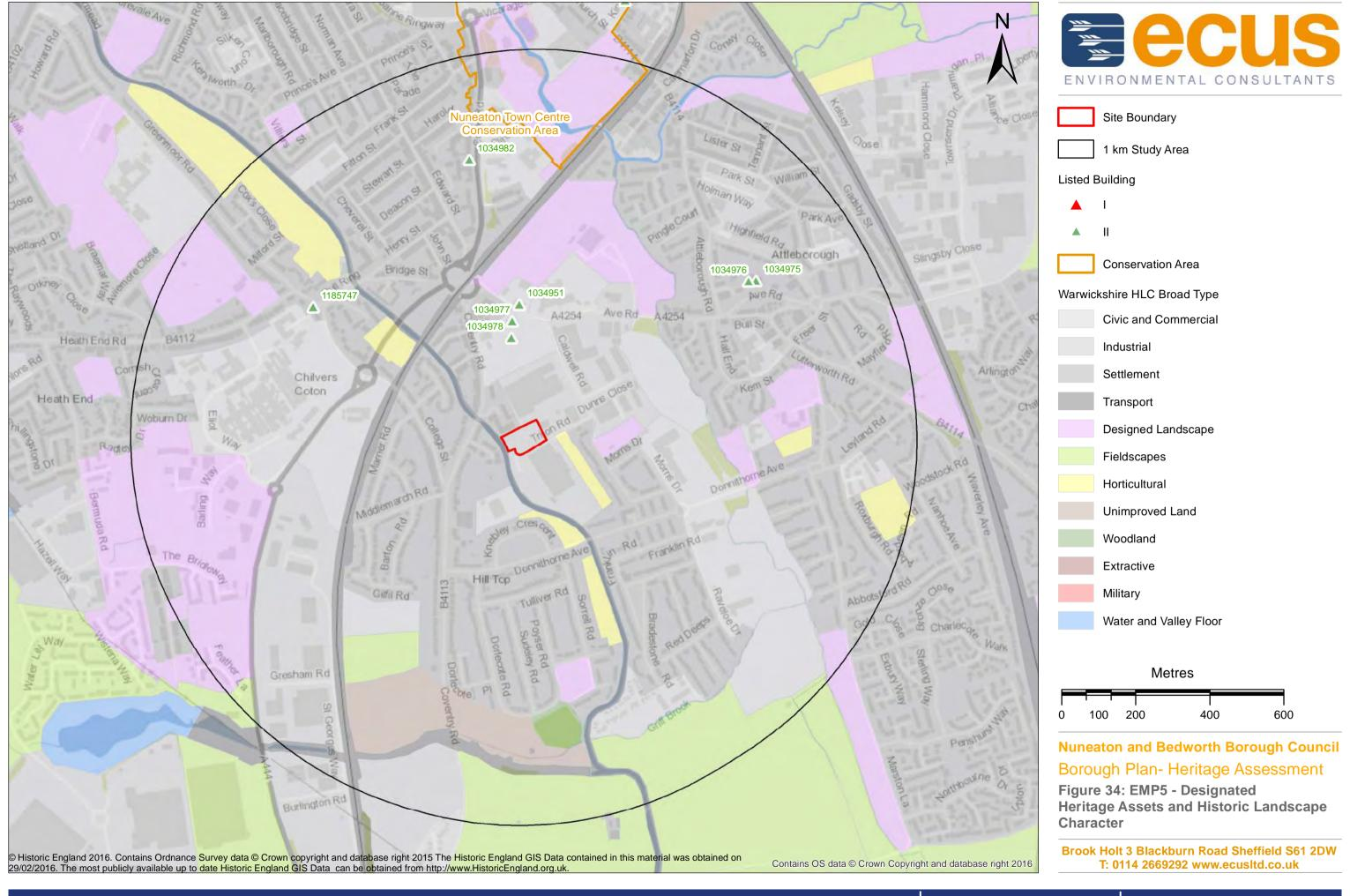
Figure 29: EMP2 - Non-designated Heritage Assets and Archaeologial **Investigations**

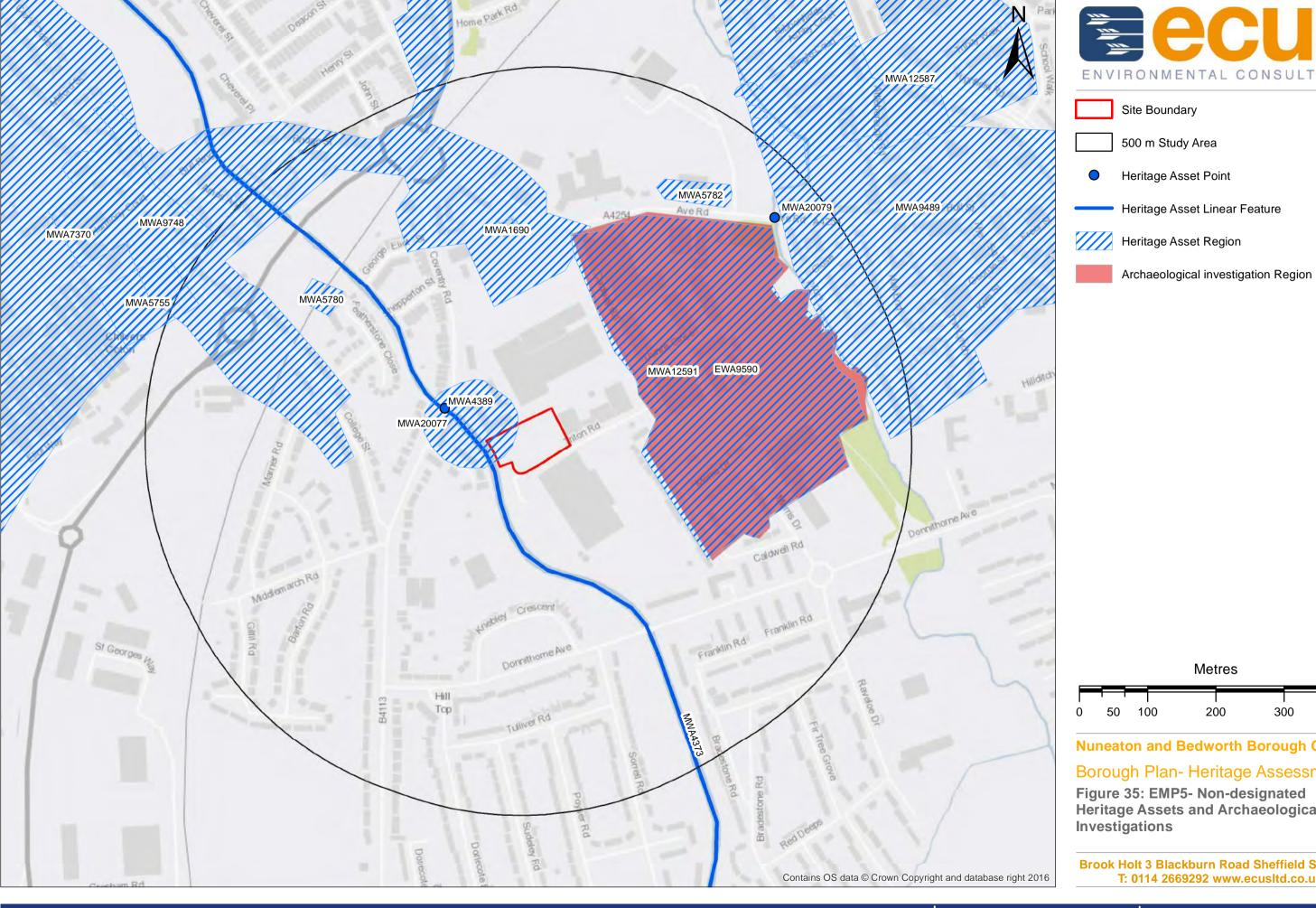




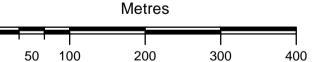






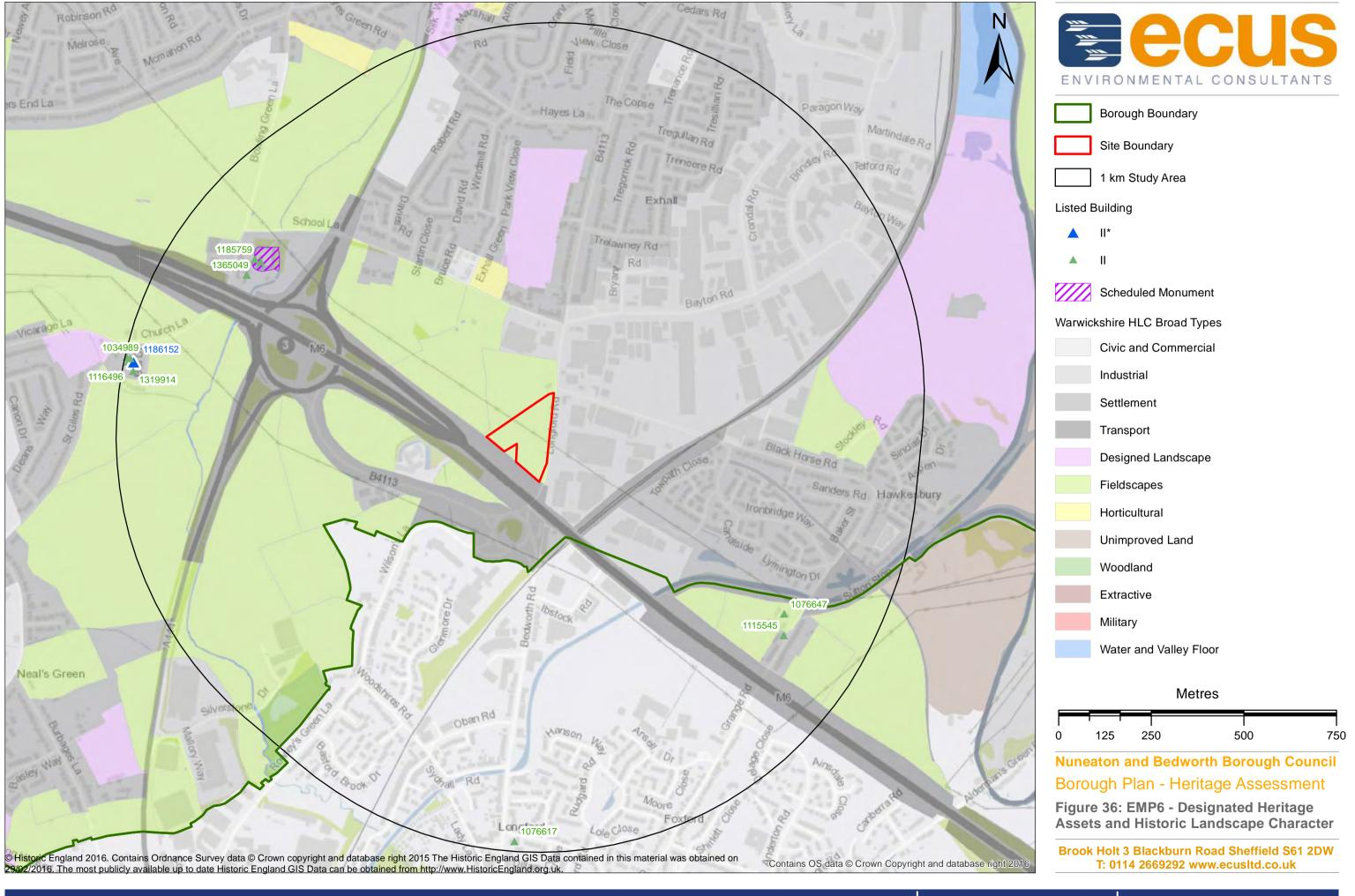


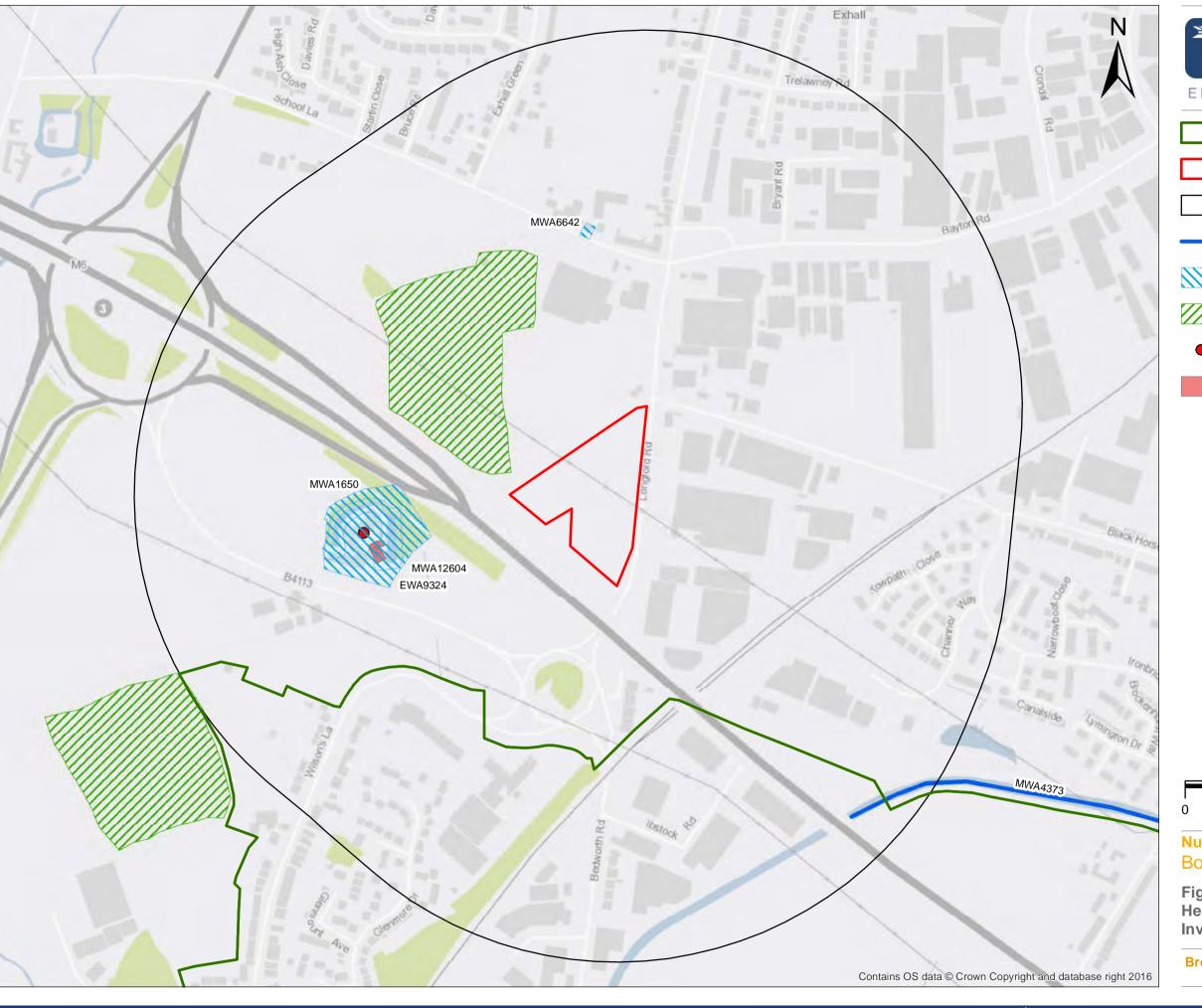





Nuneaton and Bedworth Borough Council Borough Plan-Heritage Assessment

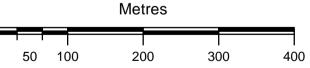
Figure 35: EMP5- Non-designated Heritage Assets and Archaeological Investigations





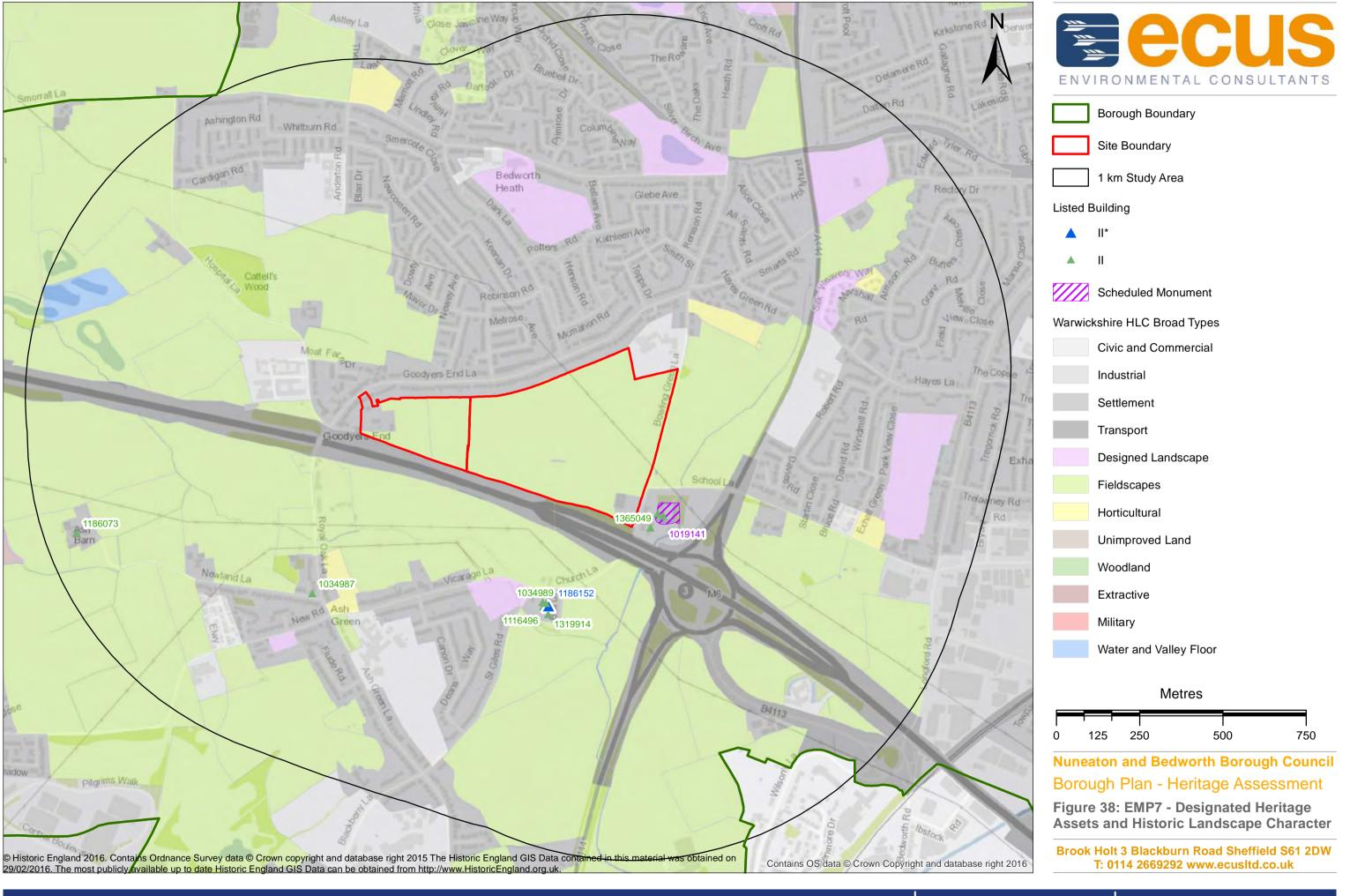


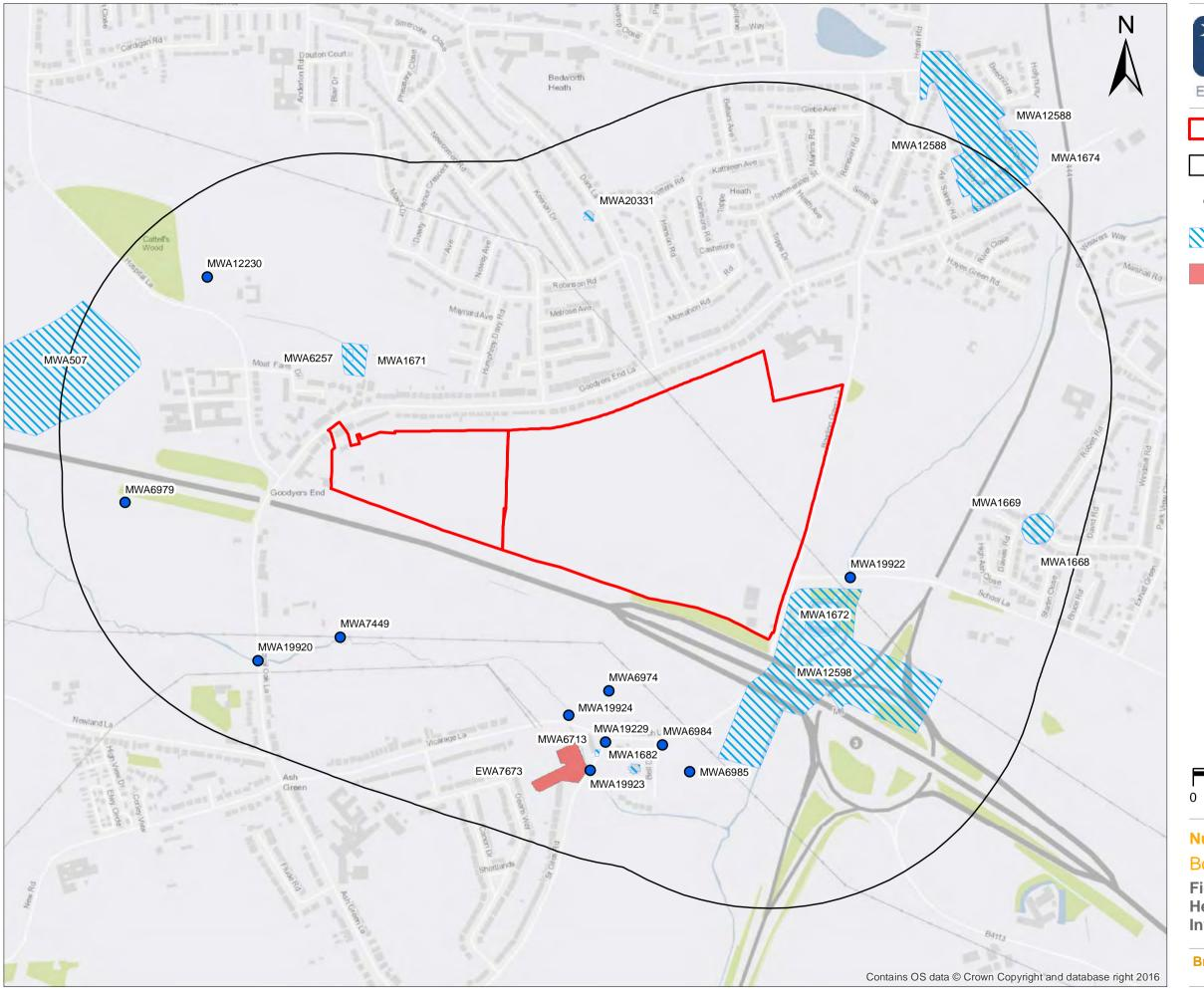
Archaeological Investigation Region



Nuneaton and Bedworth Borough Council Borough Plan - Heritage Assessment

Figure 37: EMP6 - Non-designated **Heritage Assets and Archaeological** Investigations







Site Boundary

500 m Study Area

Heritage Asset Point

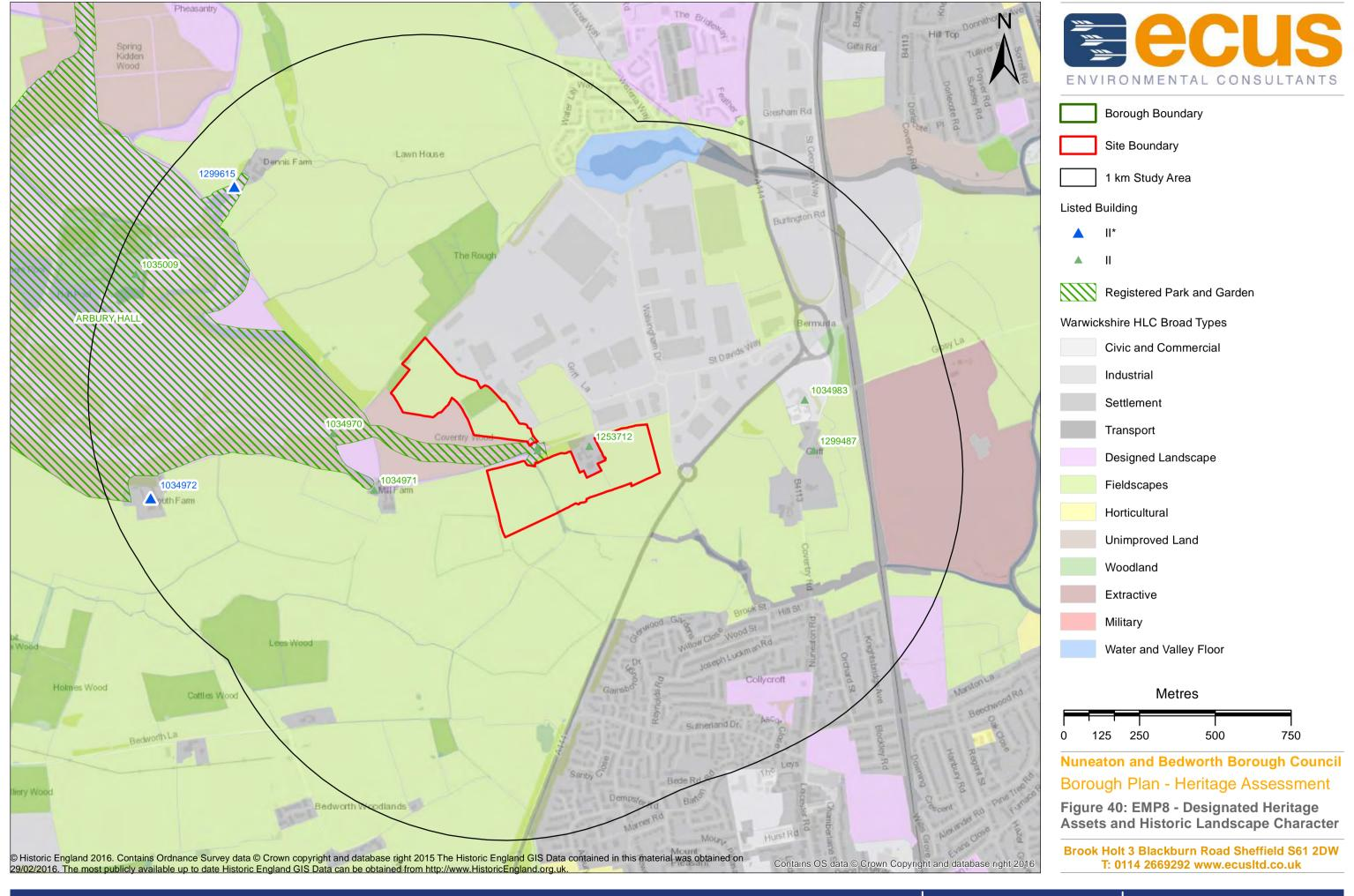
Heritage Asset Region

Area of Archaeological Investigation

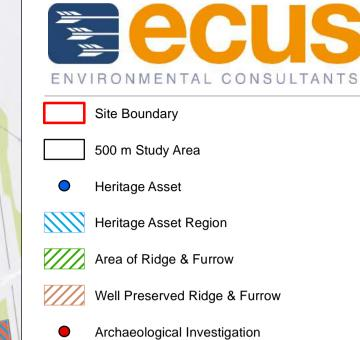
Metres 0 50 100 300 200

Nuneaton and Bedworth Borough Council Borough Plan - Heritage Assessment

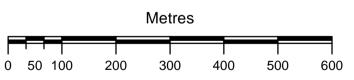
Figure 39: EMP7 - Non-designated Heritage Assets and Archaeological Investigations





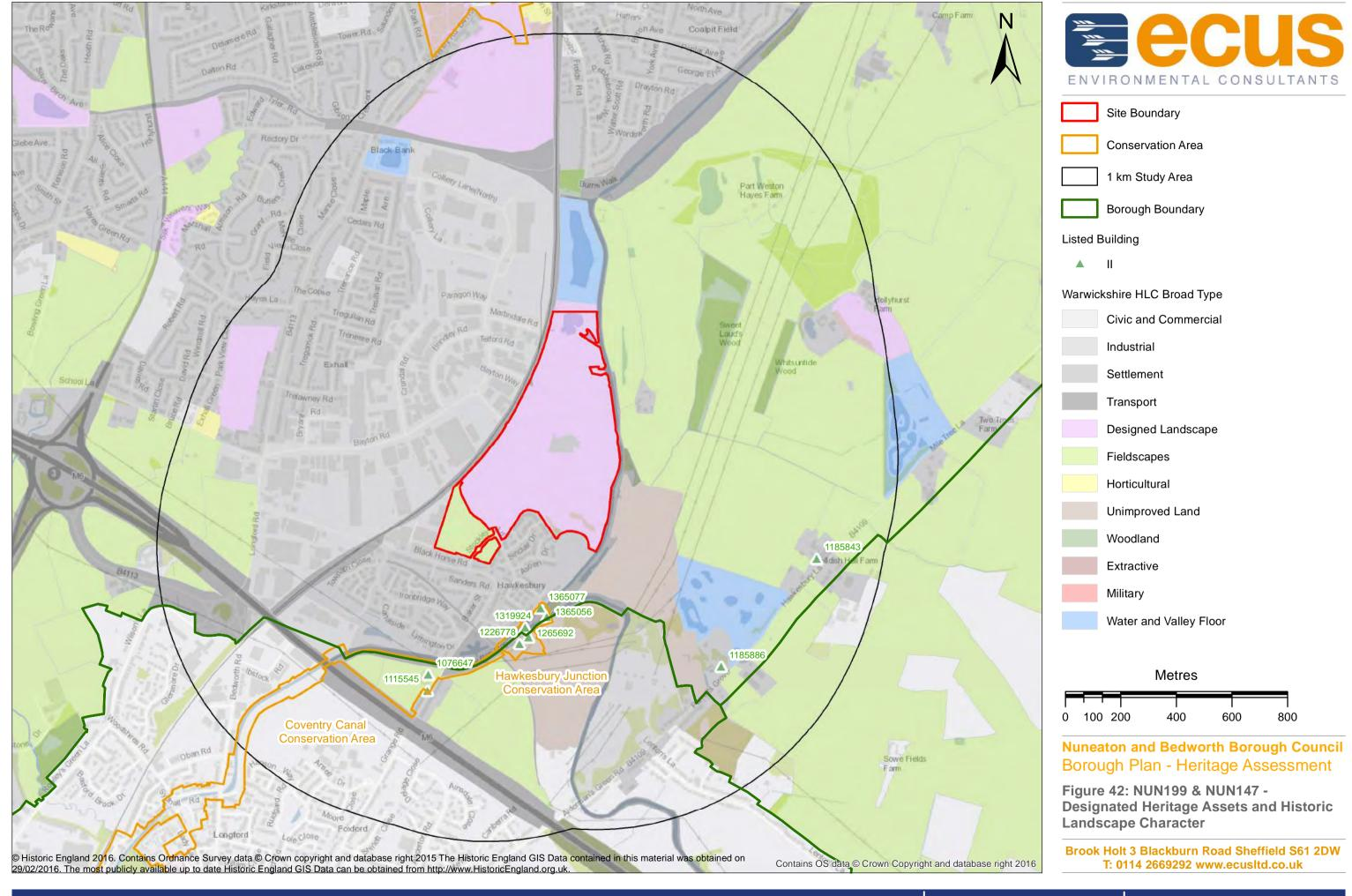


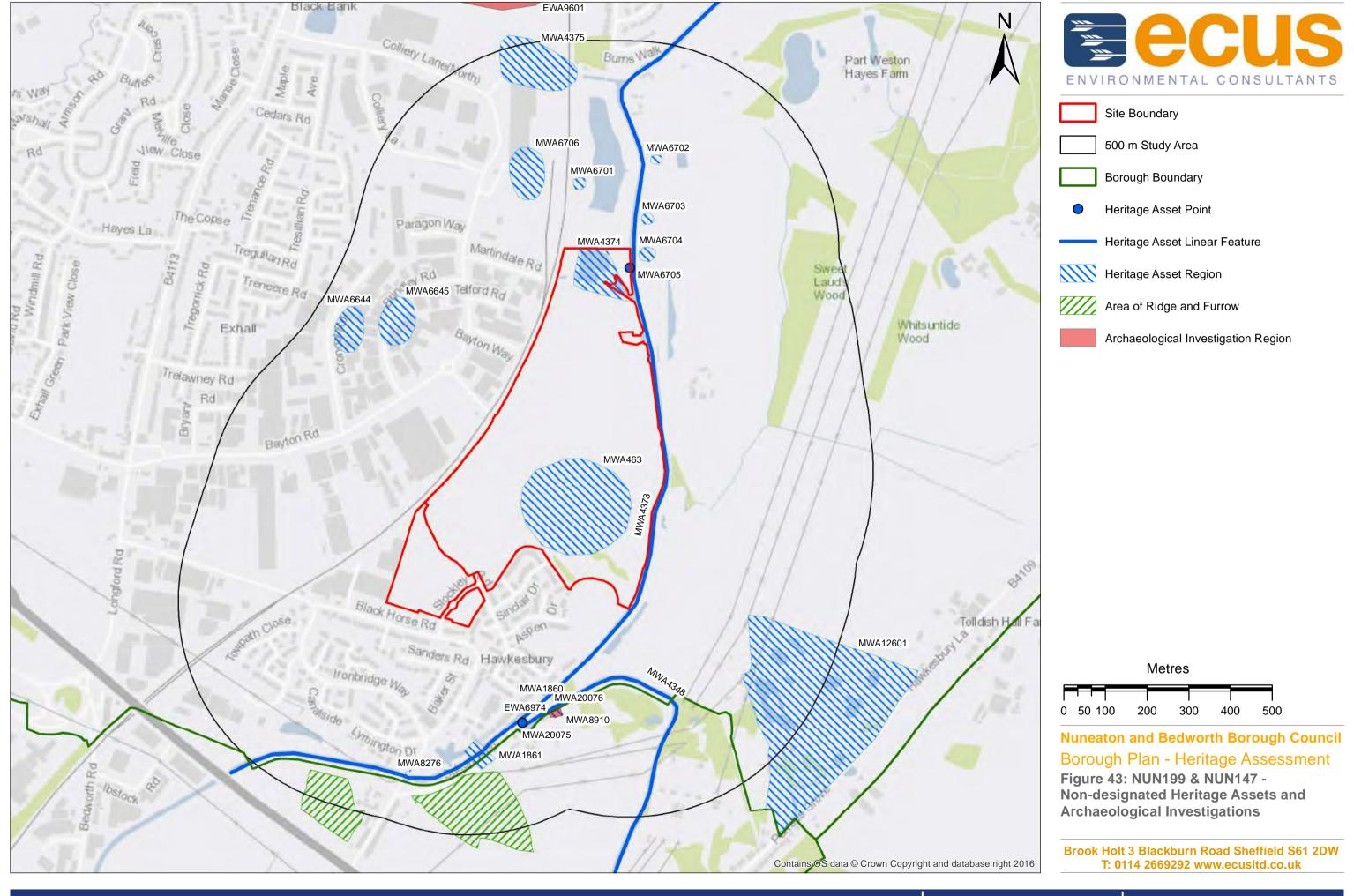
Area of Archaeological Investigation

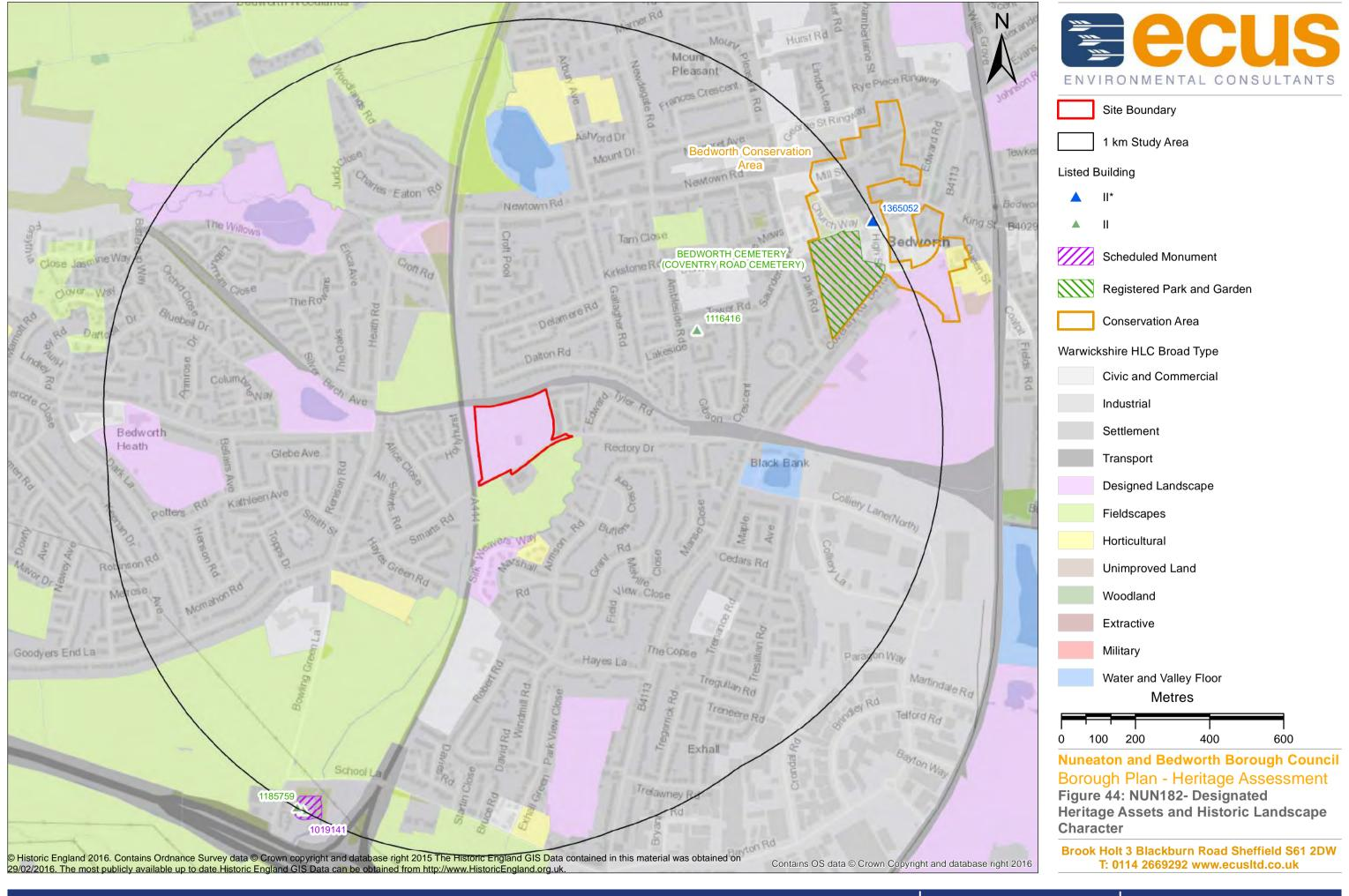


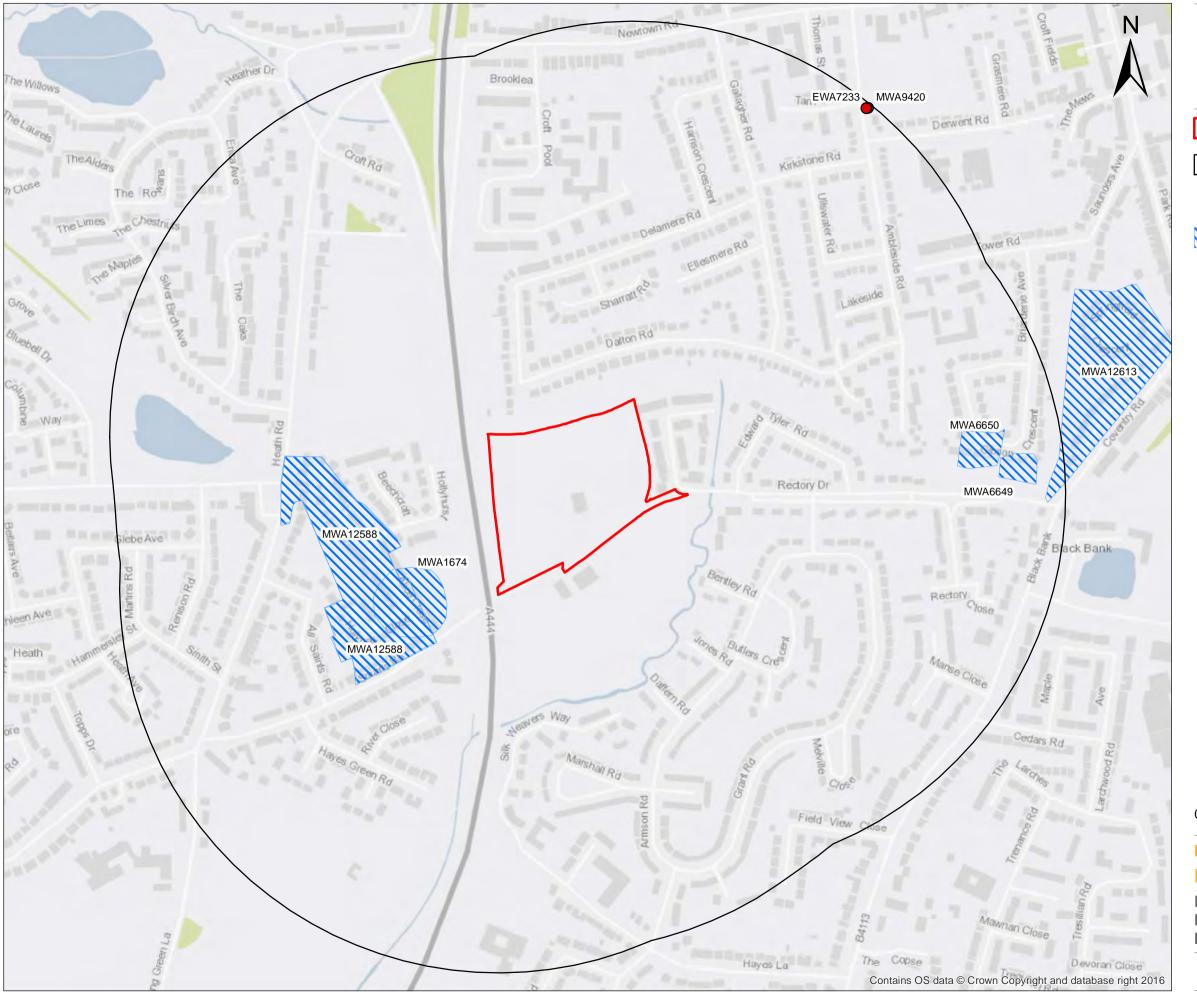
Nuneaton and Bedworth Borough Council
Borough Plan - Heritage Assessment

Figure 41: EMP8 - Non-designated Heritage Assets and Archaeological Investigations











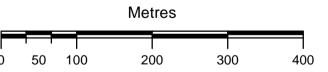
Site Boundary

500 m Study Area

Heritage Asset Point

Heritage Asset Region

Archaeological Investigation



Nuneaton and Bedworth Borough Council Borough Plan - Heritage Assessment

Figure 45: NUN182 - Non-designated Heritage Assets and Archaeological Investigations